APPENDIX 1 - PROPOSAL MAP AND SETTLEMENT INSET MAPS

Settlement Inset Map Index

00 K

- 1.1 Kendal North West
- 1.2 Kendal North East
- 1.3 Kendal South East
- 1.4 Kendal South West
- 1.5 Kendal Town Centre
- 2.1 Ulverston North
- 2.2 Ulverston South
- 2.3 Ulverston East
- 2.4 Ulverston Town Centre
- 3.1 Grange over Sands North
- 3.2 Grange over Sands South
- 3.3 Grange over Sands Town Centre
- 4.1 Kirkby Lonsdale
- 4.2 Kirkby Lonsdale Town Centre
- 5.1 Milnthorpe (with Ackenthwaite)
- 5.2 Milnthorpe Village Centre
- 6 Allithwaite
- 7 Arnside *
- 8 Broughton in Furness
- 9 Burneside
- 10 Burton in Kendal and Clawthorpe
- 11 Cartmel
- 12 Endmoor with Gatebeck
- 13 Flookburgh and Cark
- 14 Great Urswick & Little Urswick
- 15 Greenodd & Penny Bridge
- 16 Holme
- 17 Kirkby in Furness
- 18 Levens
- 19 Natland
- 20 Oxenholme
- 21 Storth & Sandside **
- 22 Swarthmoor

- 23 Aldingham
- 24 Barbon and Casterton
- 25 Bardsea
- 26 Baycliff
- 27 Beetham and Slack Head ***
- 28 Brigsteer
- 29 Carr Bank ****
- 30 Crooklands
- 31 Gilpin Bridge, near Levens
- 32 Gleaston and Dendron
- 33 Grayrigg
- 34 Heversham and Leasgill
- 35 Leece
- 36 Lindal in Furness
- 37 Meal Bank
- 38 Old Hutton including Middleshaw and Bridge End
- 39 Scales
- 40 Sedgwick
- 41 Stainton with Adgarley

Maps marked with asterisks have been superseded, see below for latest maps:

- see AONB DPD Inset Map 1
- ** see AONB DPD Inset Map 4
- *** see AONB DPD Inset Map 2
- **** see AONB DPD Policies Map

Available at www.southlakeland.gov.uk/aonb-dpd and at select inspection points.

Key				
	located for Development			
Н	ousing Allocation			
E	mployment allocation	M	Development Brief required for site	
////// M	lixed use allocation		Broad location for housing	
S	ite for other uses		Broad location for employment	
	evelopment boundary			
I and to	be Safeguarded			
	Green gap			
F	Public open space		Neighbourhood Plan Local Green Space	
////// A	Amenity open space (no public access)			
::::::::: C	Outdoor sports facilities			
	Historic Parks and Gardens			
	Existing employment site			
• • F	Protected route of Lancaster Canal			
	oment and Heritera Designation	_		
	nment and Heritage Designations Conservation Area	S		
	Listed Building			
	y Nature Conservation Sites			
	(SSSI, SAC/SPA, RAMSAR, UK Nature Reserv	es and LPO	s)	
Non-Stat	tutory - Other Recognised Biodiversity	Sites / Are	as of Interest	
35555 ((RIGS, County Wildlife Sites and Verges)			
and an an	UK Priority Habitats			
	AONB (see AONB DPD Policies map)			
<u></u>	Scheduled Ancient Monument			
Flood Risk Zones Note: Flood risk Zones are updated quarterly. See www.environment-agency.co.uk for details.				
	Zone 2: Medium probability	aroa quarro		
Z	Zone 3a: High probability			
	Zone 3b: Functional floodplain			
Retail				
	Primary frontages			
5	Secondary frontage			
Primary shopping areas				
	Town Centre Boundary			
Other				
	Lake District or Yorkshire Dales Natio	nal Park		
	Extended areas of the National Parks	August 20°	16	
Saved Local Plan policies in the 'old' South Lakeland Local Plan 2006 apply in these areas				
	until replaced by Lake District or Yorkshir	e Dales Na		
	Outside South Lakeland District		Kendal Canal Head Area	
	Neighbourhood Area Boundary for Ne	ighbourho	od Plan	

Key - Update for Maps 6 & 11 (Following the making of the Allithwaite and Cartmel Neighbourhood Plan April 2024) **Land Allocated for Development** Housing Allocations Development Boundary Land to be Safeguarded Green Gap Public Open Space Amenity Open Space (no public access) Outdoor Sports Facilities Neighbourhood Plan Local Green Space **Environment and Heritage Designations** Conservation Area Listed Building **Statutory Nature Conservation Sites** (SSSI, SAC/SPA, RAMSAR, UK Nature Reserves and LPOs) Non-statutory - Other Recognised Biodiversity Sites / Areas of Interest (RIGS, County Wildlife Sites and Verges) **""** UK Priority Habitats Flood Risk Zones Zone 2: Medium probability Zone 3a: High probability Zone 3b: Functional floodplain

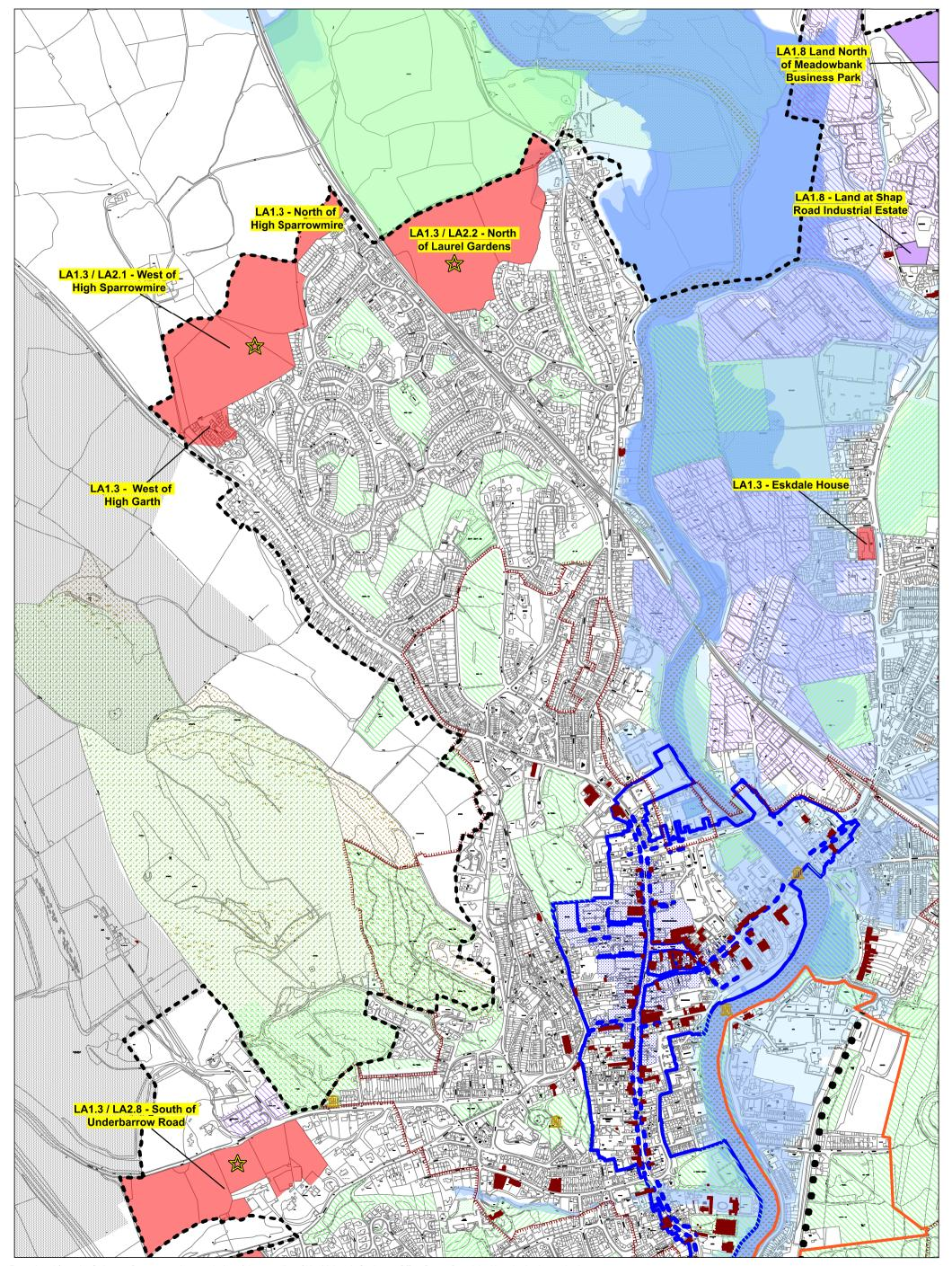
Map 1.1

August 2019

Kendal North West







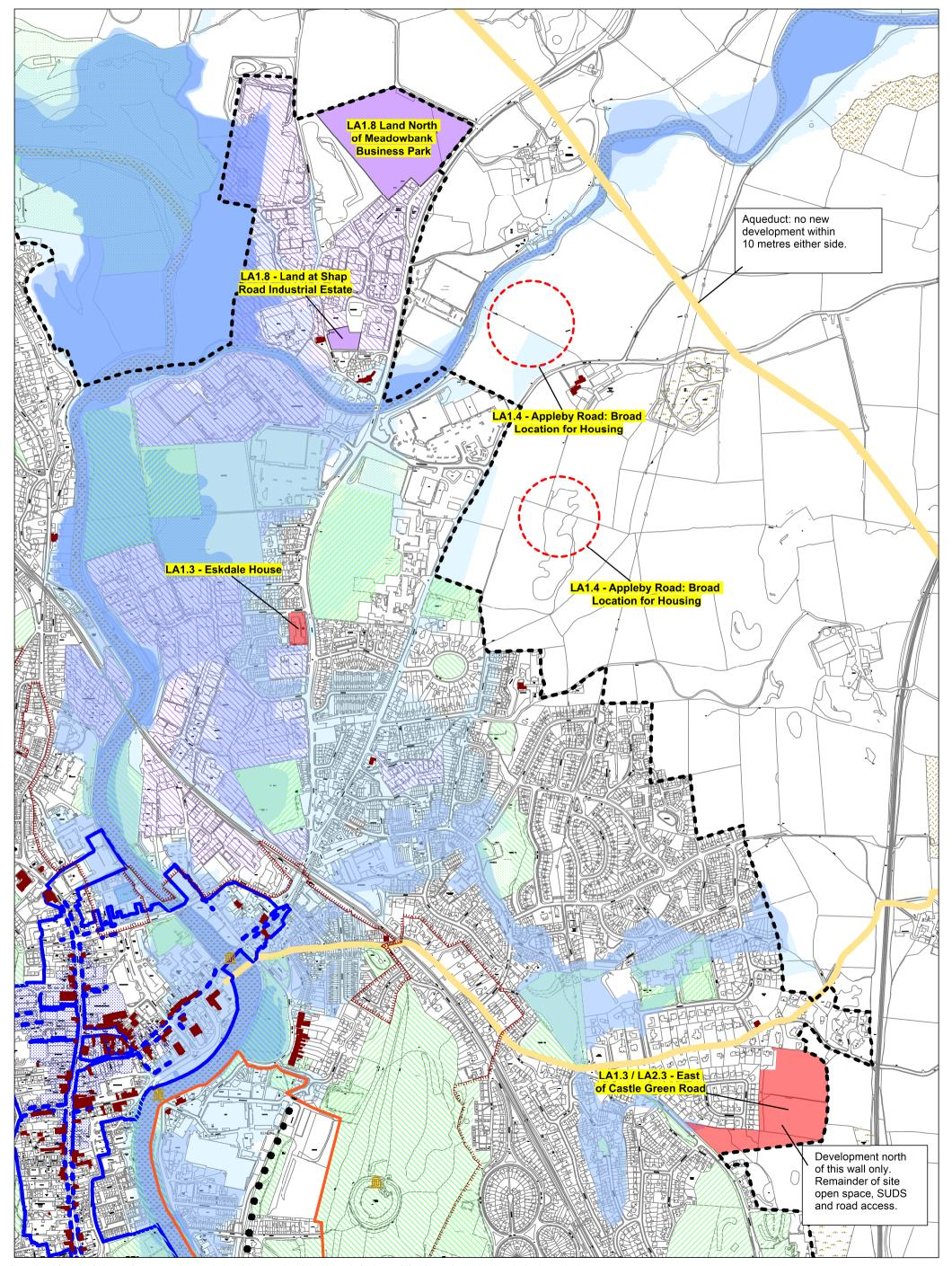
Map 1.2

August 2019

Kendal North East



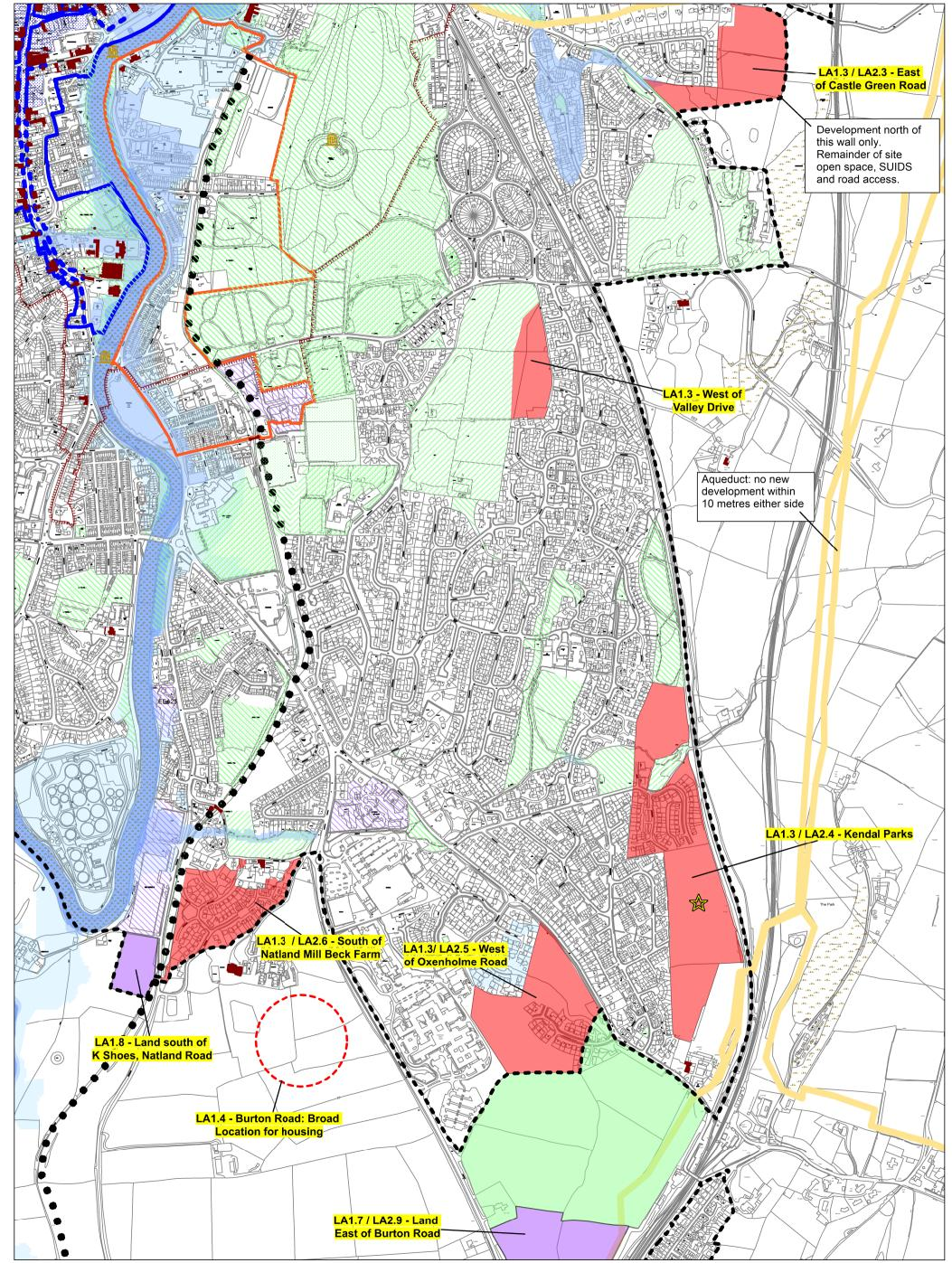




Kendal South East





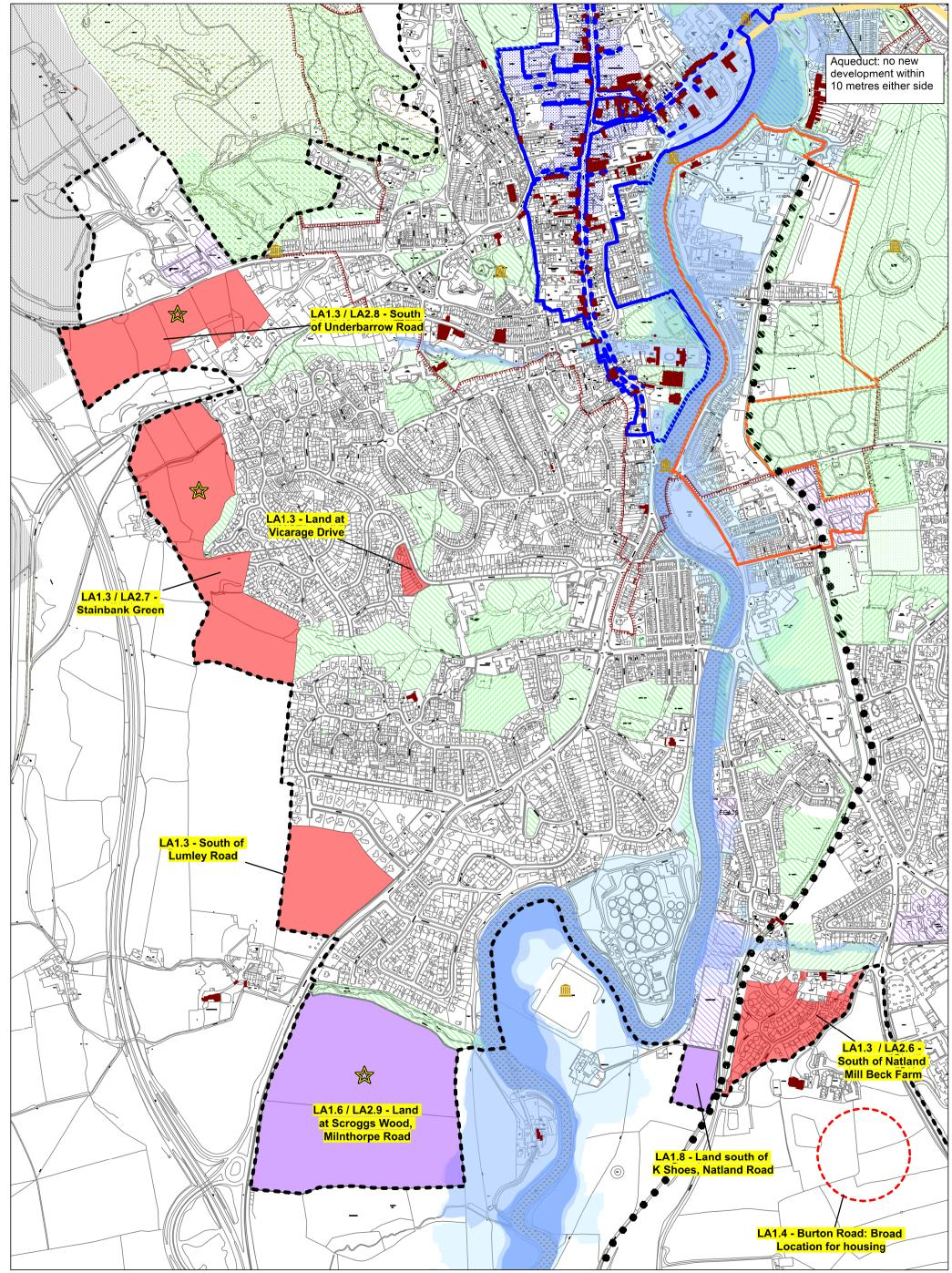


August 2019

Kendal South West







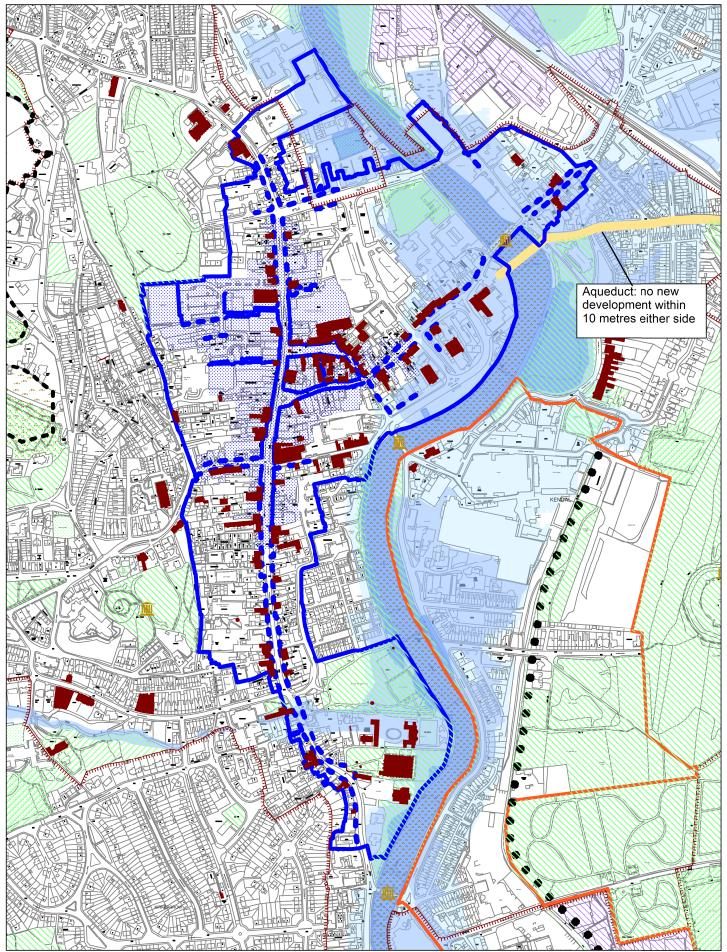
Map 1.5

August 2019

Kendal Town Centre



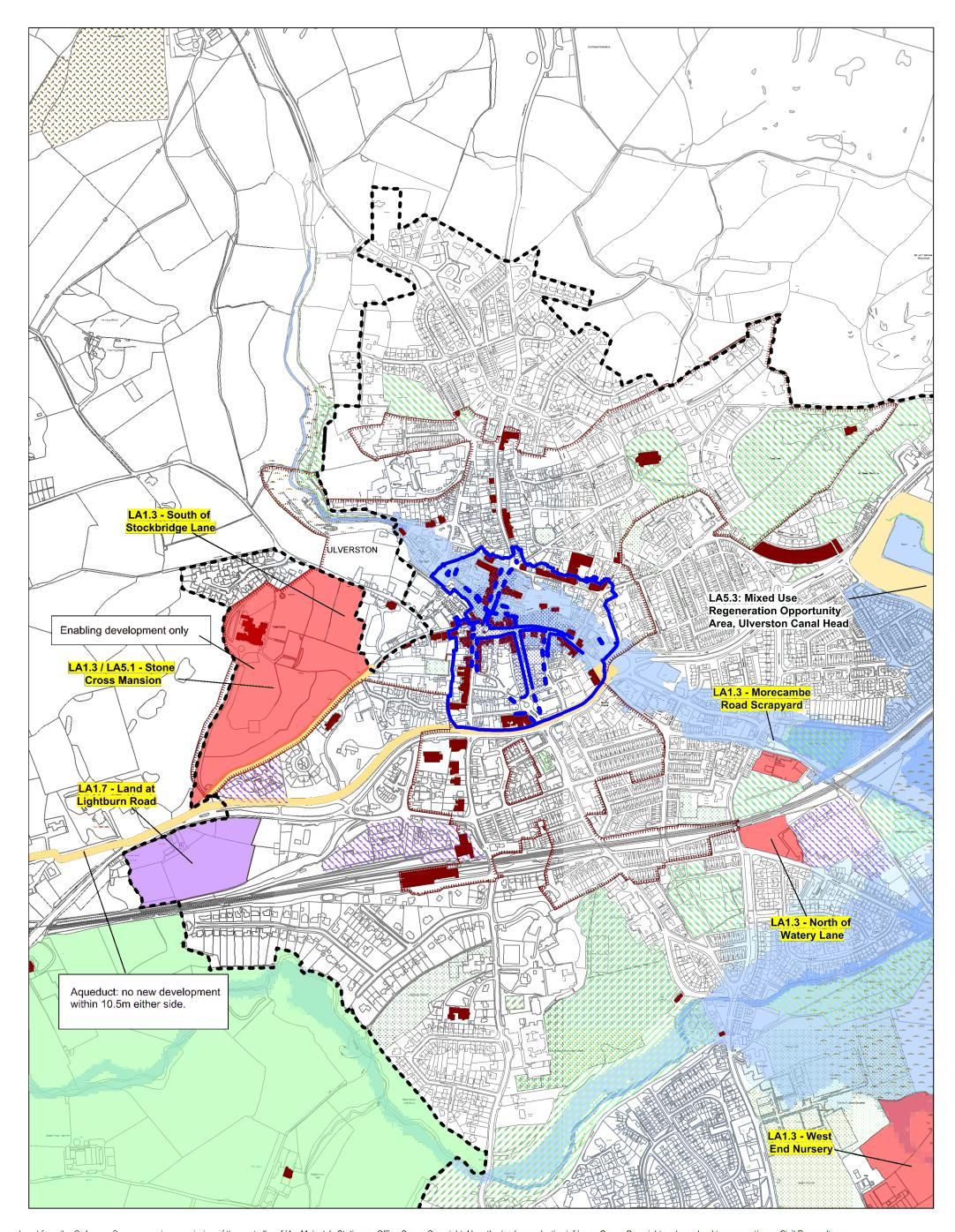




Ulverston North



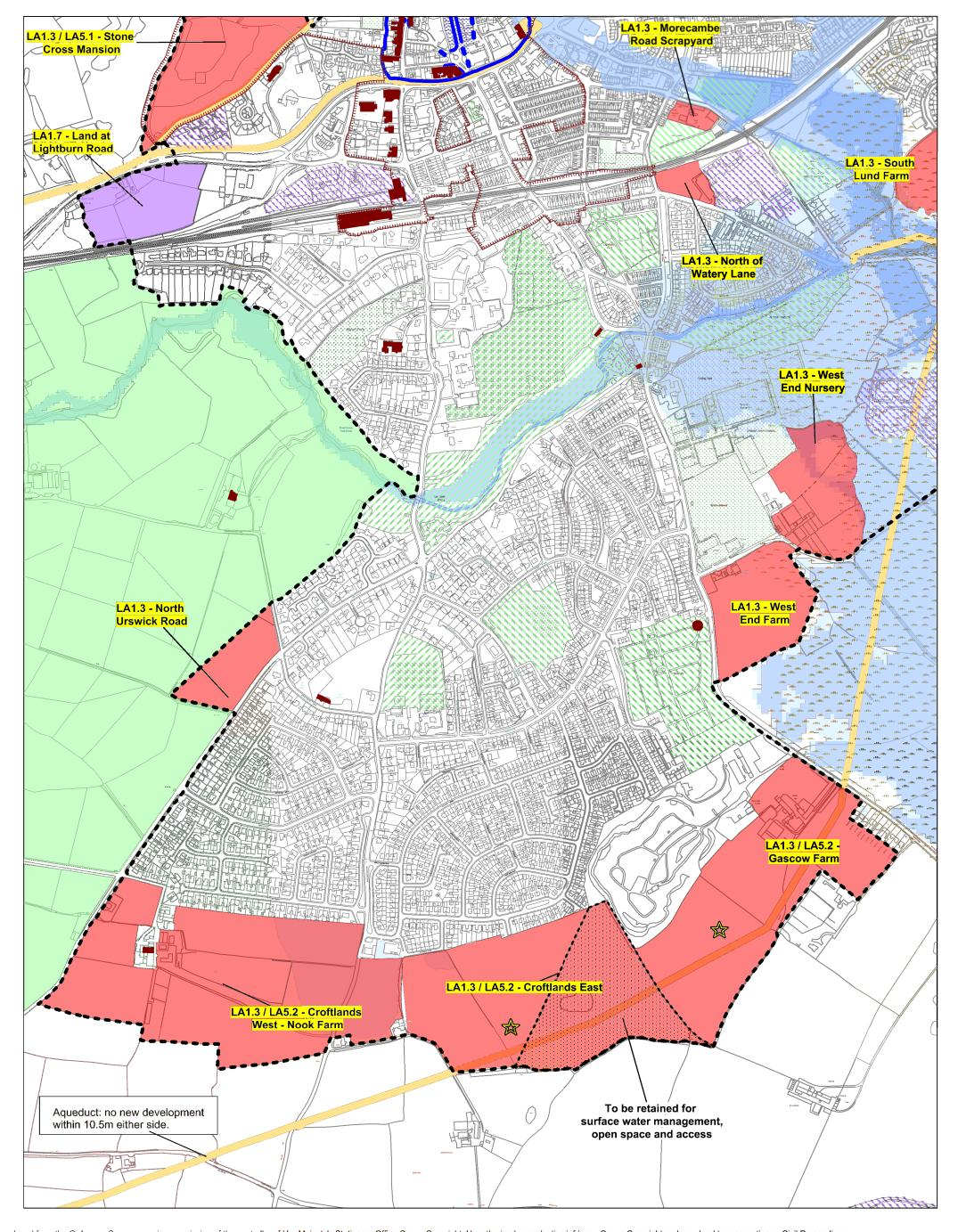




Ulverston South



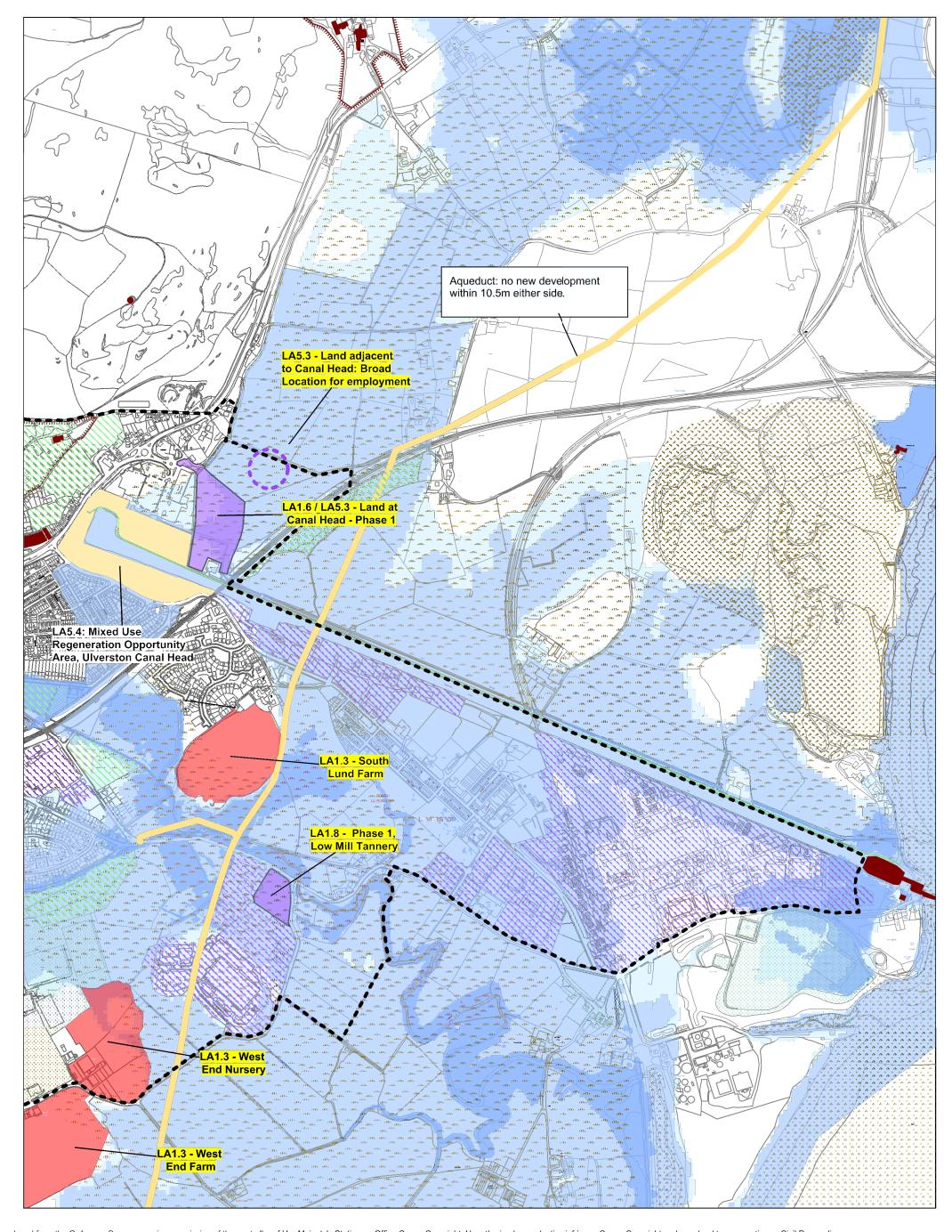




Ulverston East







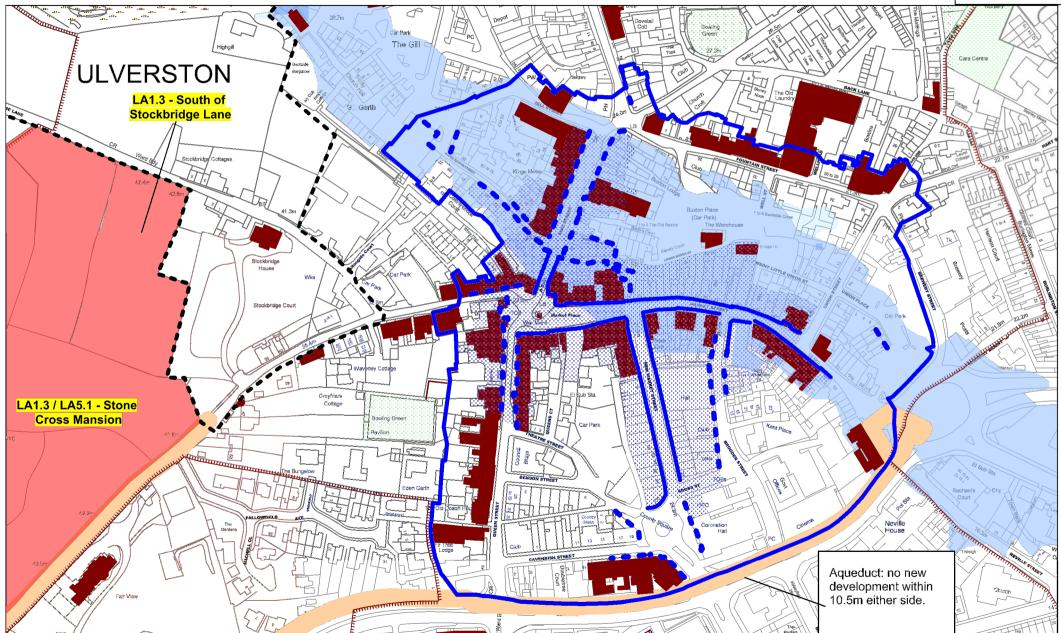
Map 2.4

17/12/2013

Ulverston Town Centre







Reproduced from the Ordnance Survey mapping permission of the controller of Her Majesty's Stationary Office Crown Copyright. Unauthorised reproduction infringes Crown Copyright and may lead to prosecution or Civil Proceedings. Licence No. 100024277.

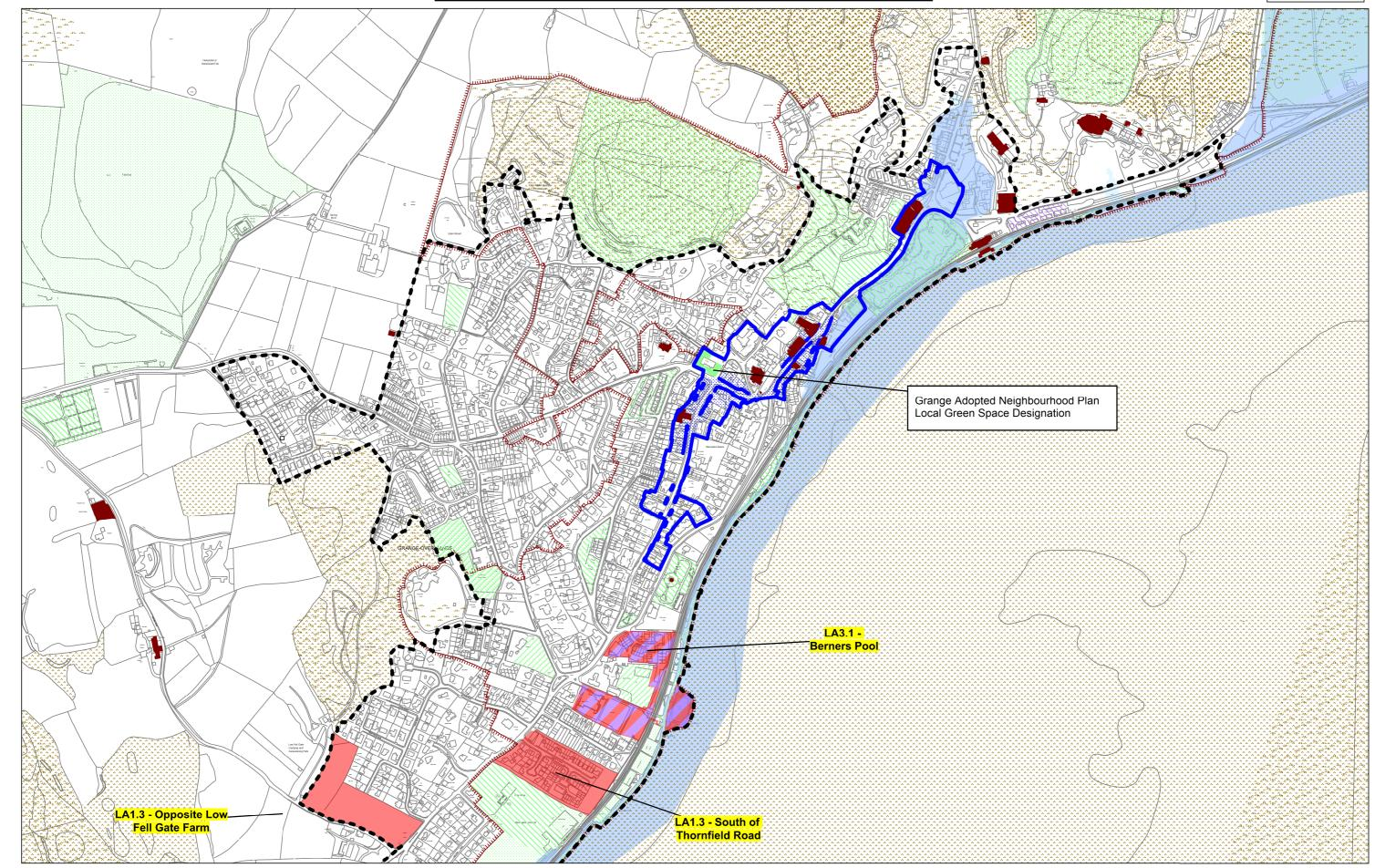
Map 3.1

August 2019

Grange North



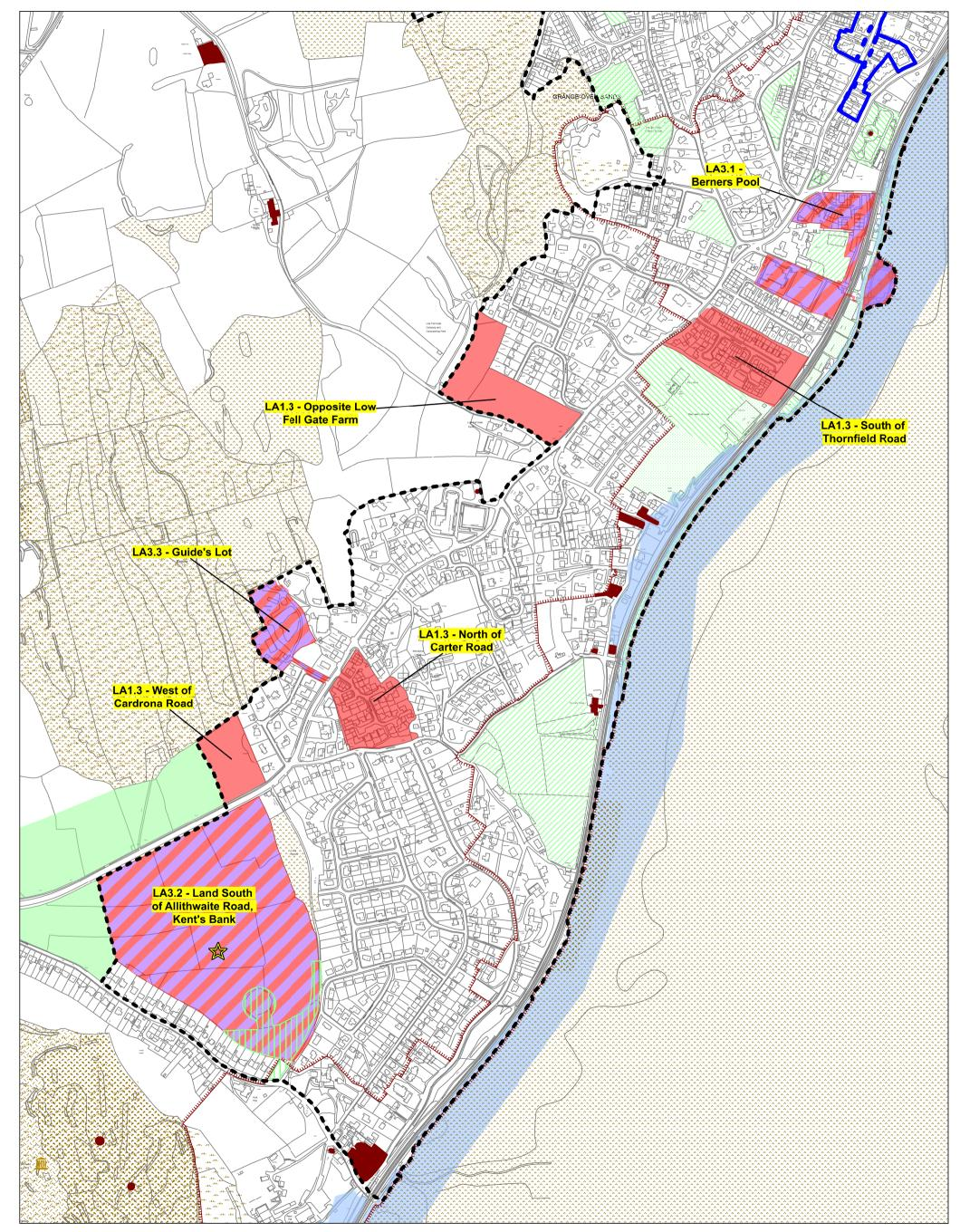




Grange South







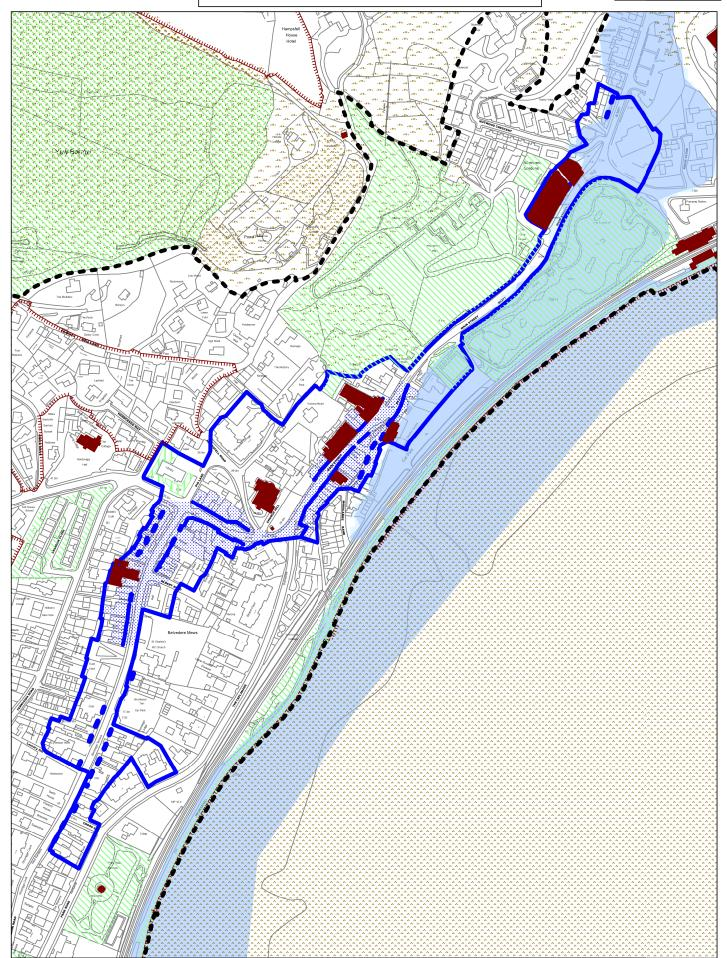
Map 3.3

August 2019

Grange over Sands Town Centre







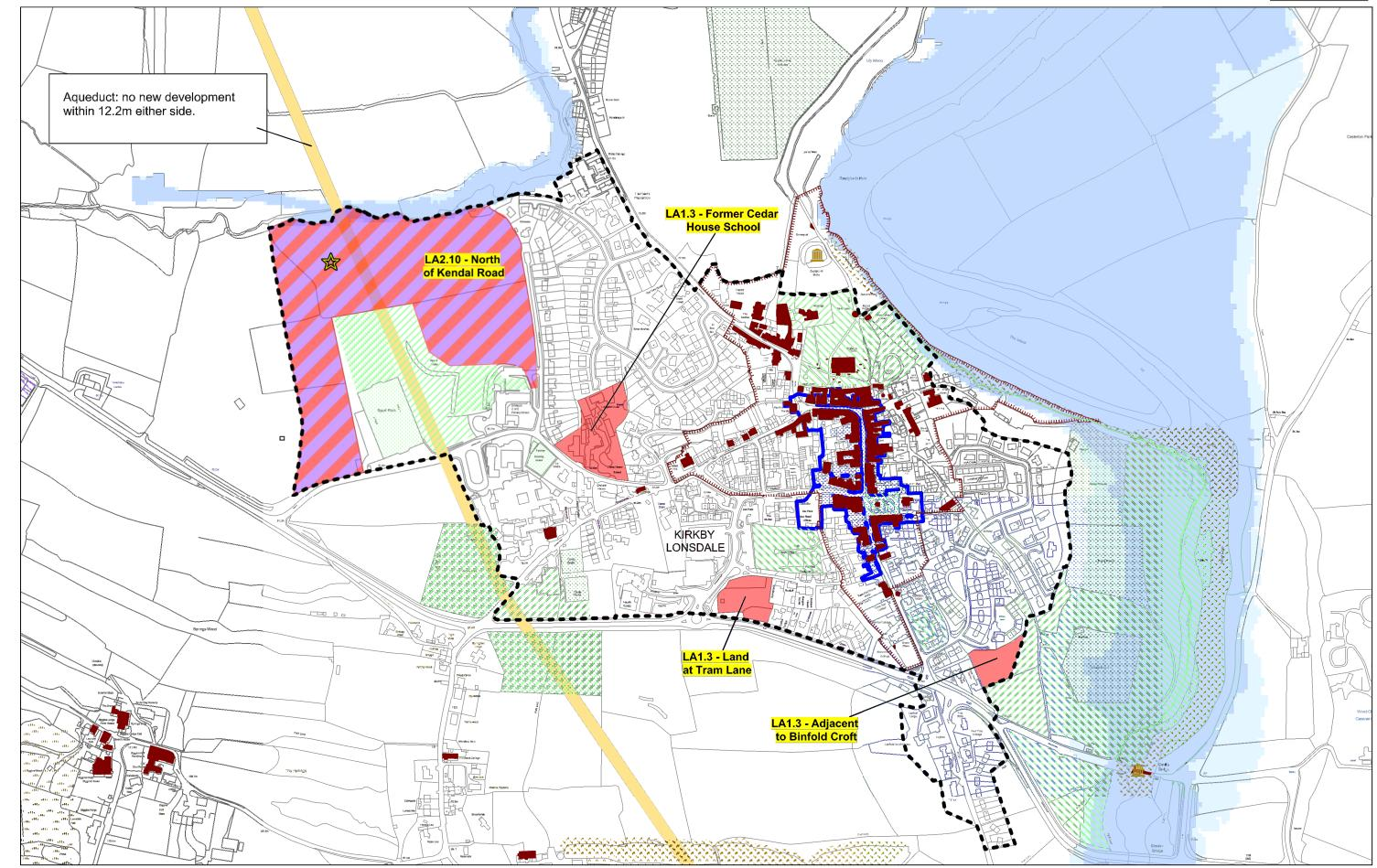
Map 4.1

April 2013. No change since submission in May 2012 other than to reflect new map key.

Kirkby Lonsdale







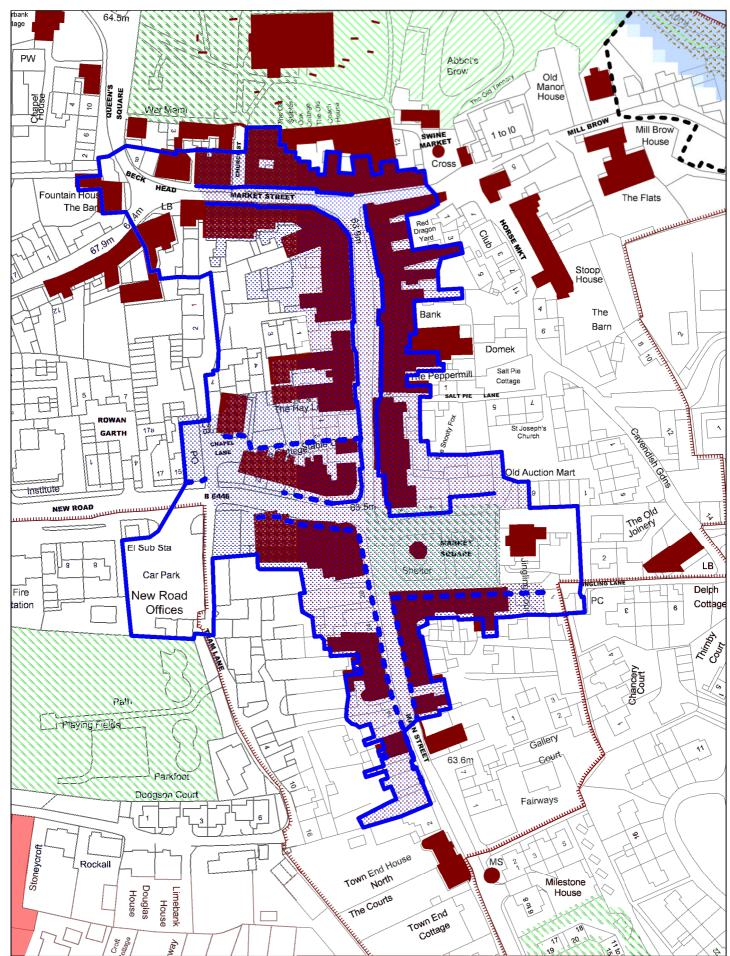
Map 4.2

17/12/2013

Kirkby Lonsdale Town Centre



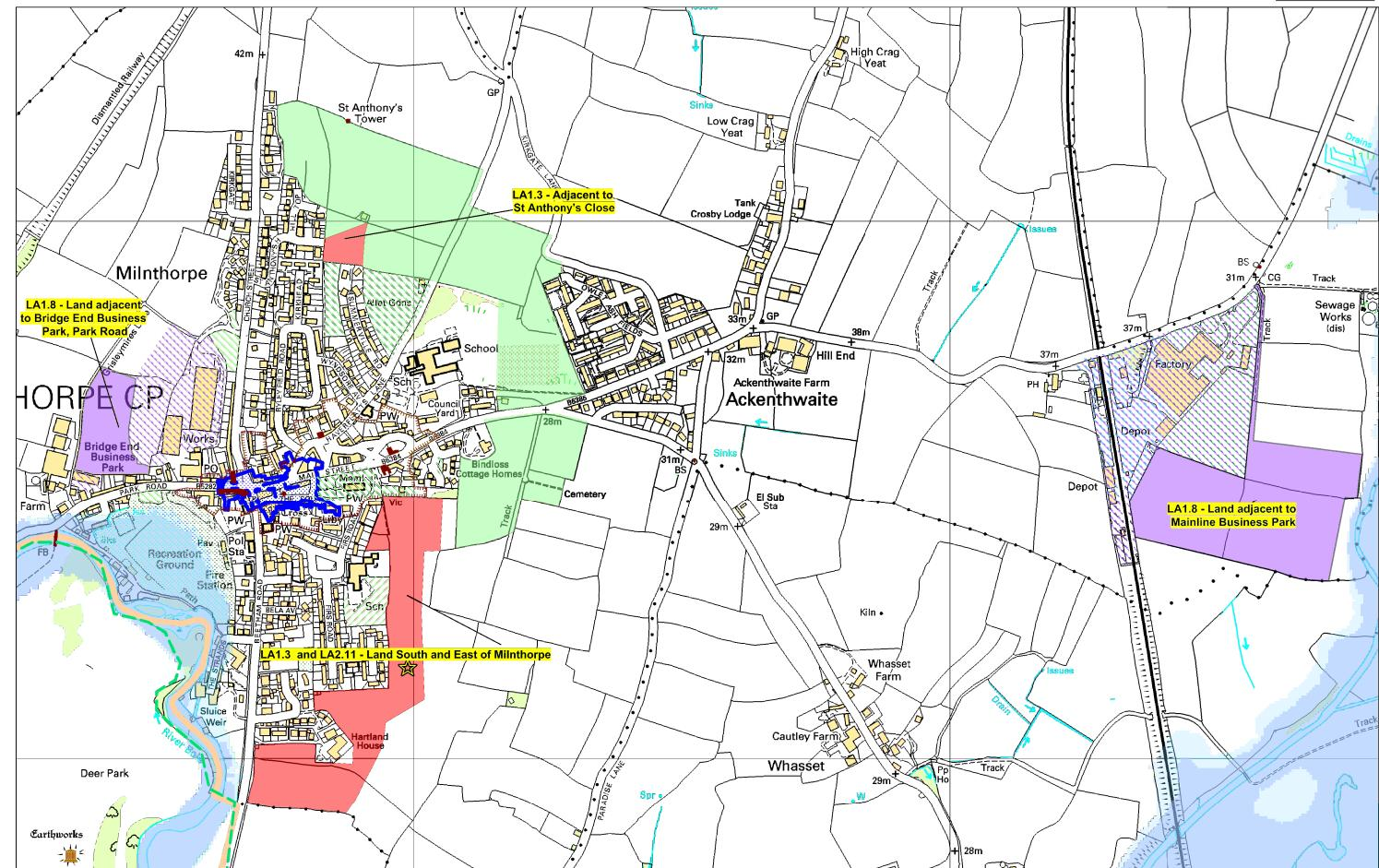




Milnthorpe and Ackenthwaite



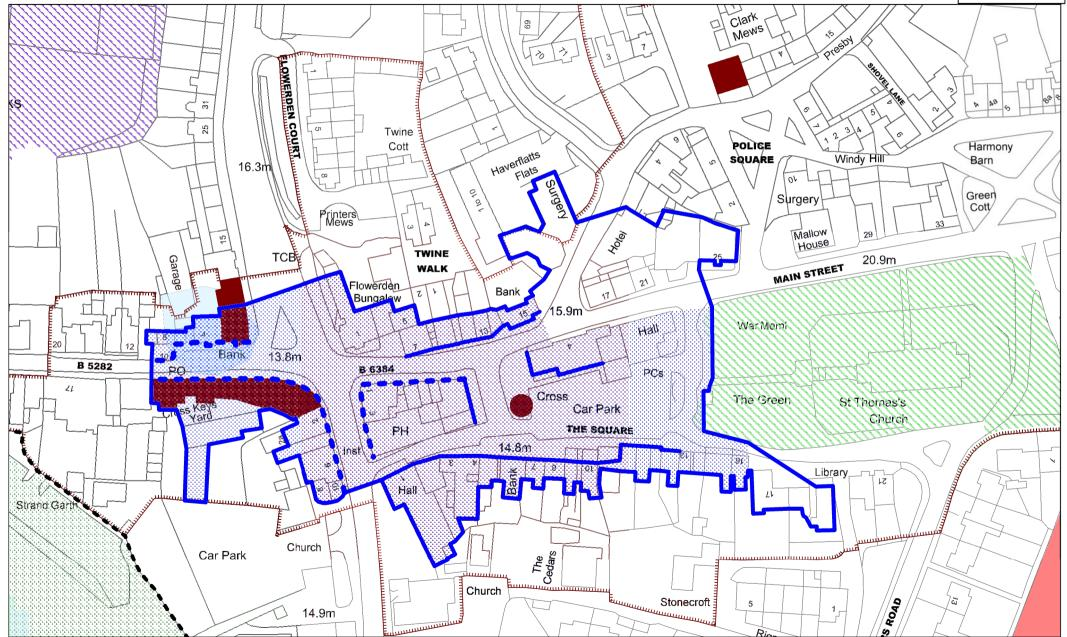




Milnthorpe Village Centre







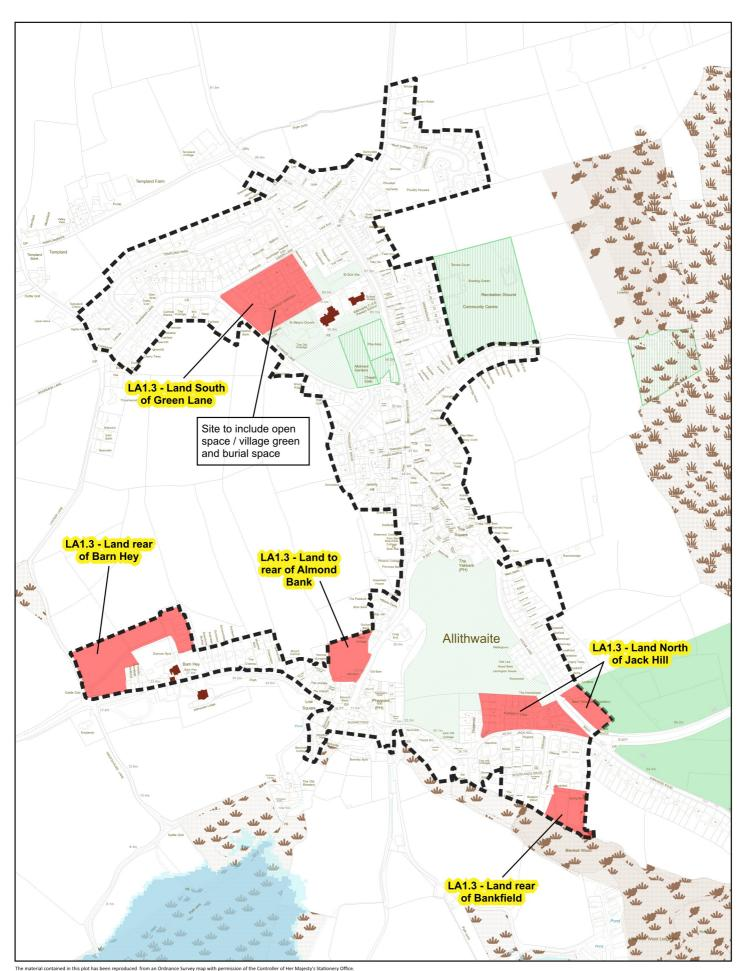
Reproduced from the Ordnance Survey mapping permission of the controller of Her Majesty's Stationary Office Crown Copyright. Unauthorised reproduction infringes Crown Copyright and may lead to prosecution or Civil Proceedings. Licence No. 100024277.

Map 6 30/04/2024

Allithwaite



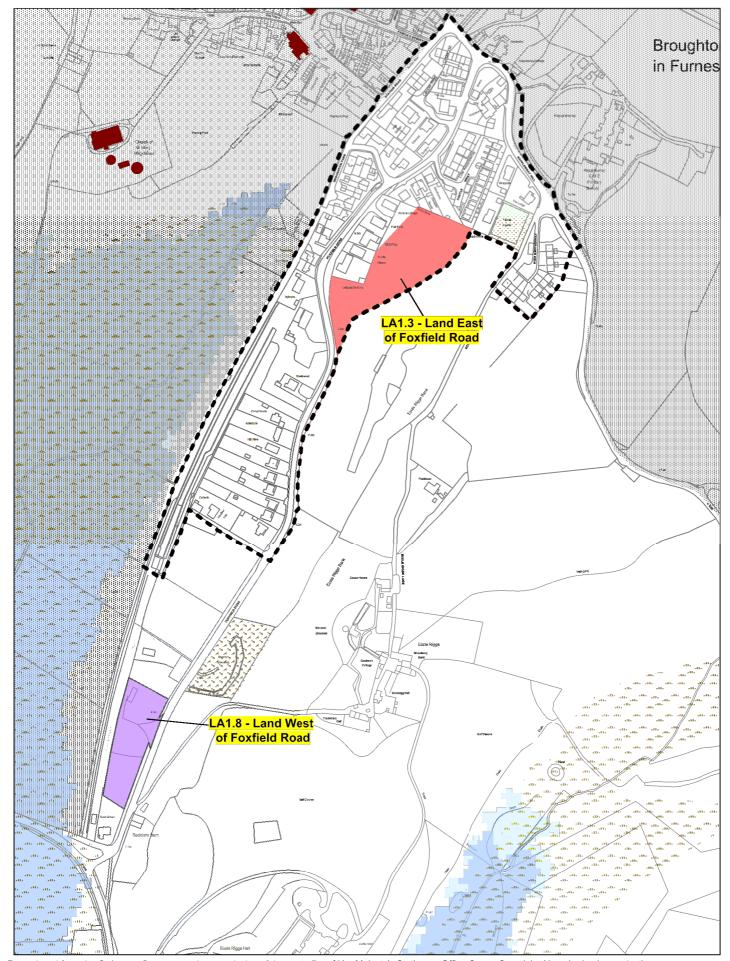




Broughton in Furness







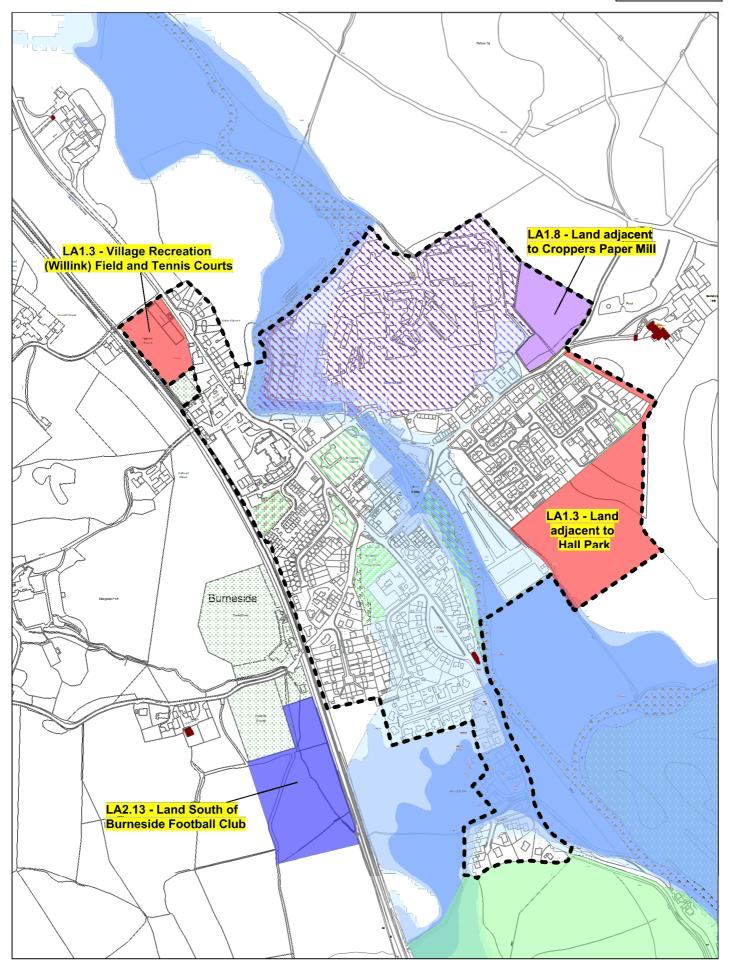
Map 9

17/12/3013

Burneside



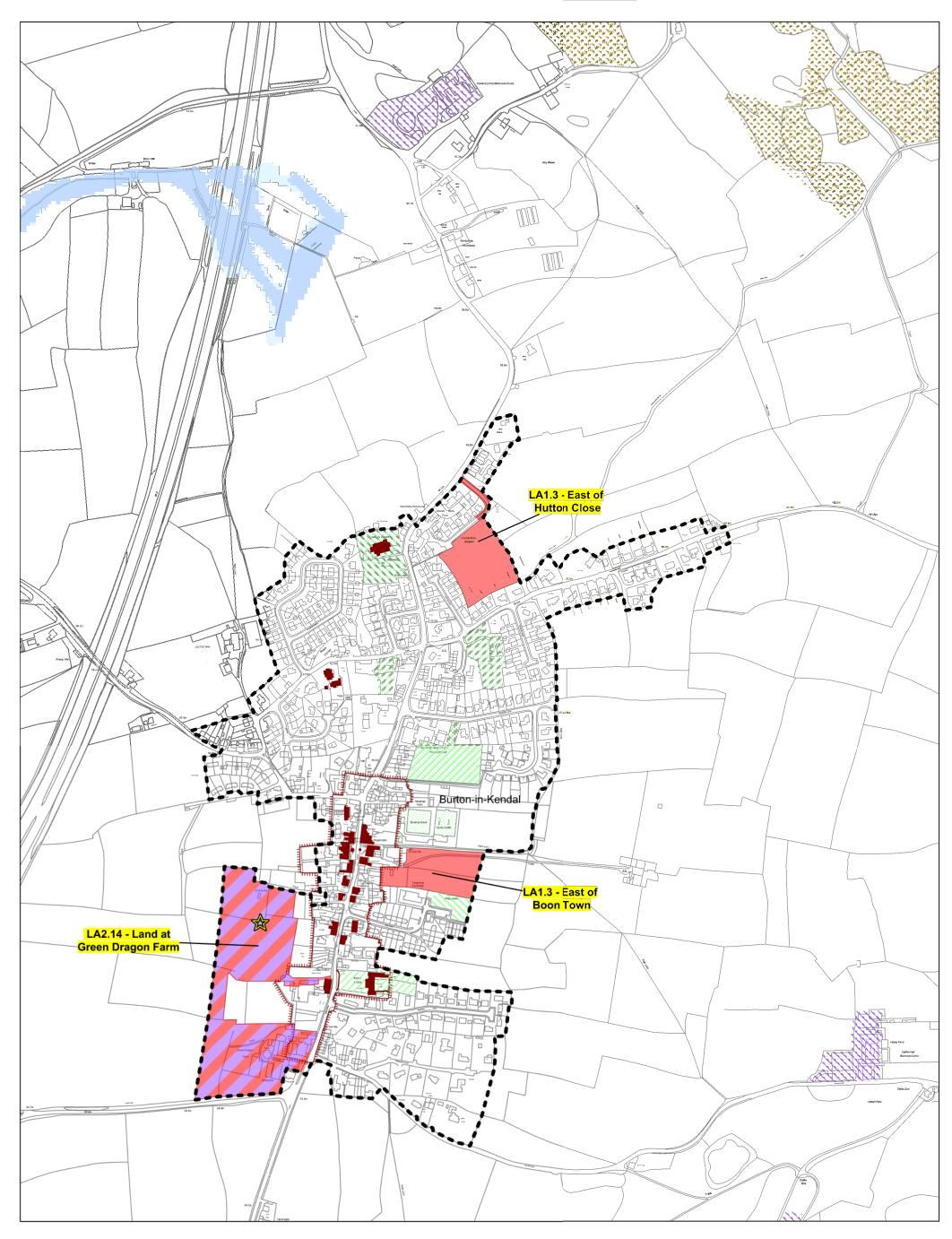




Burton in Kendal



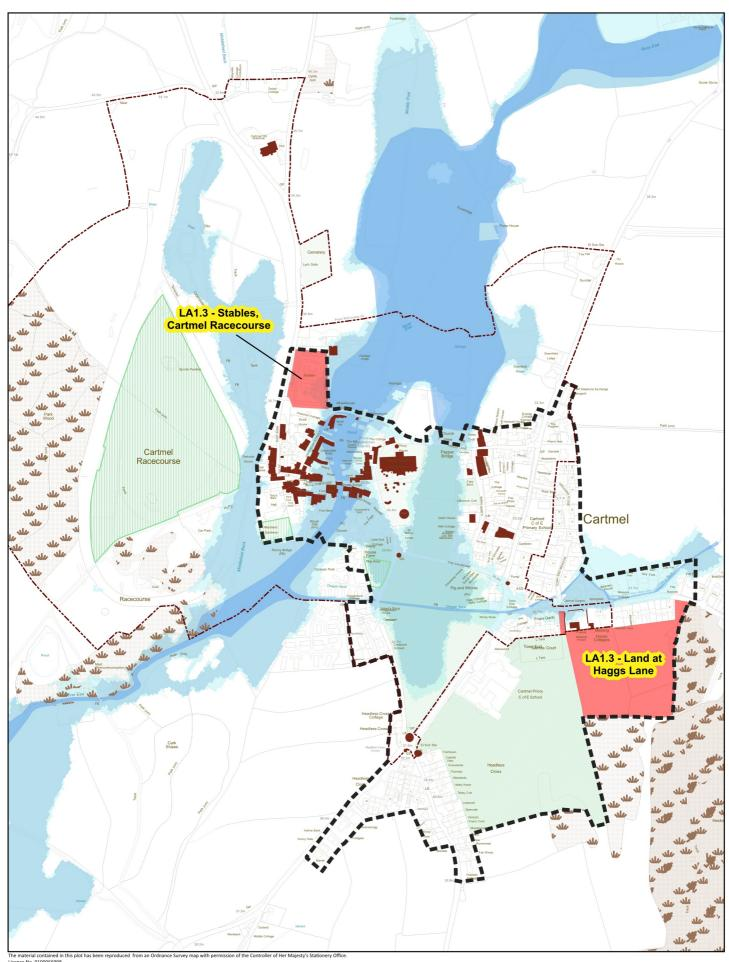




Cartmel



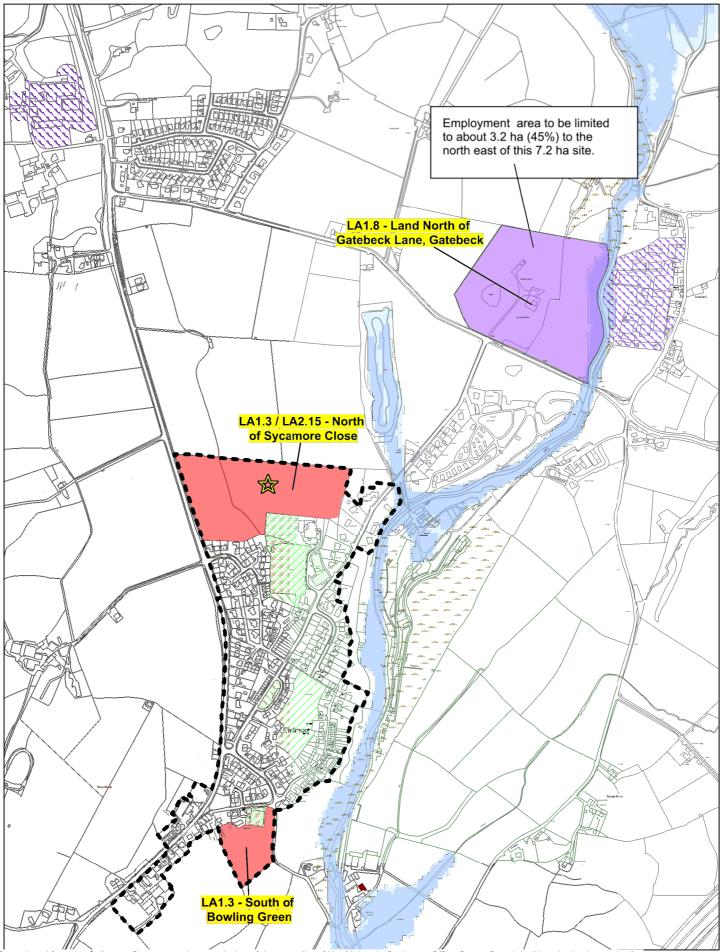




Endmoor with Gatebeck





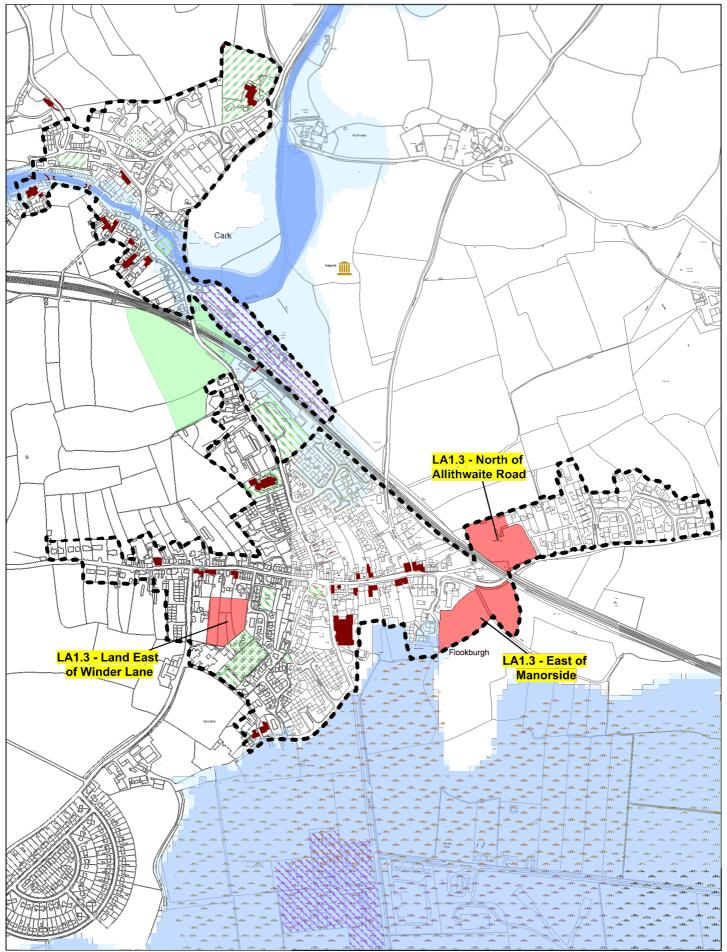


Reproduced from the Ordnance Survey mapping permission of the controller of Her Majesty's Stationary Office Crown Copyright. Unauthorised reproduction infringes Crown Copyright and may lead to prosecution or Civil Proceedings. Licence No. 100024277.

Flookburgh and Cark







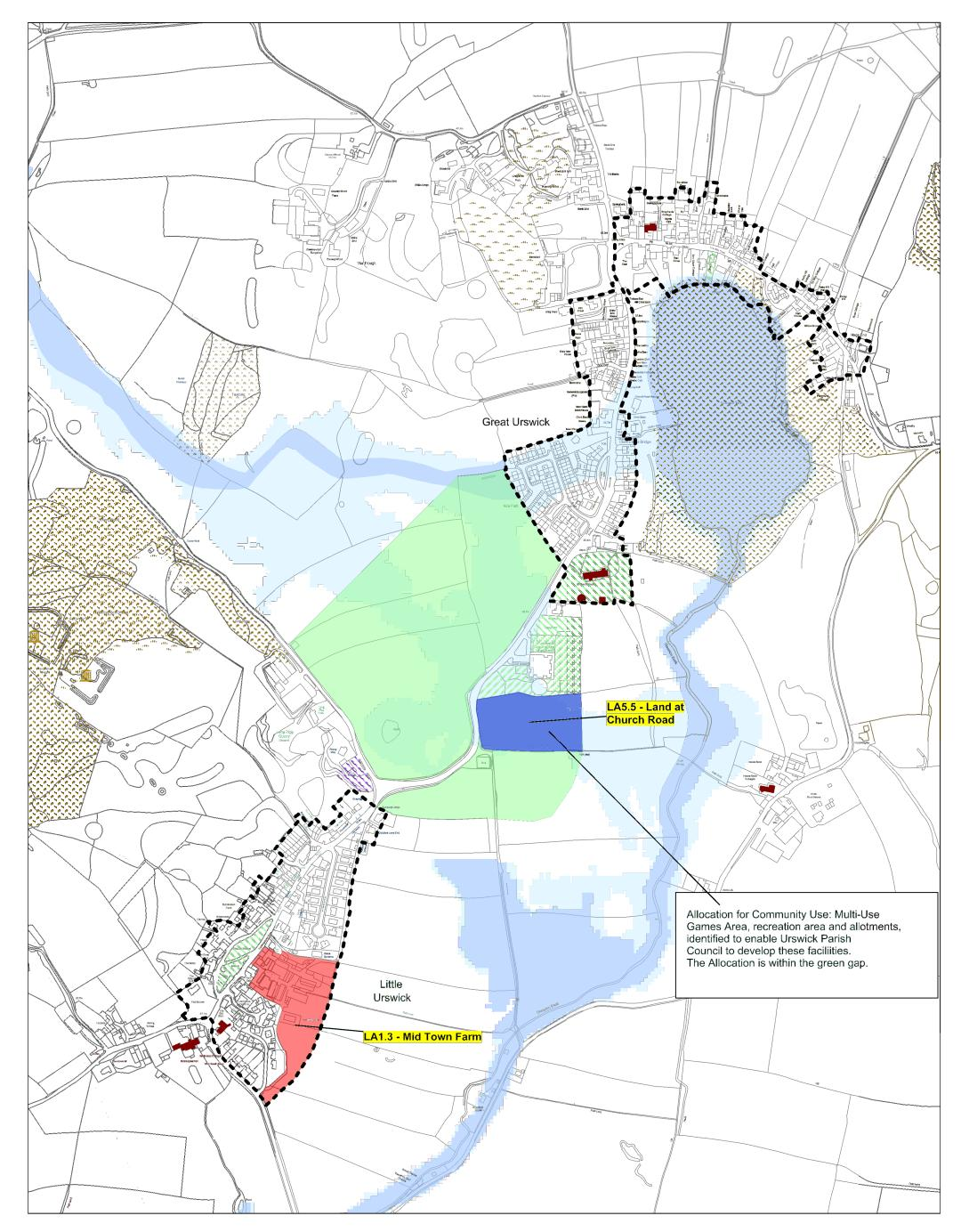
Map 14

17/12/2013

Great Urswick & Little Urswick



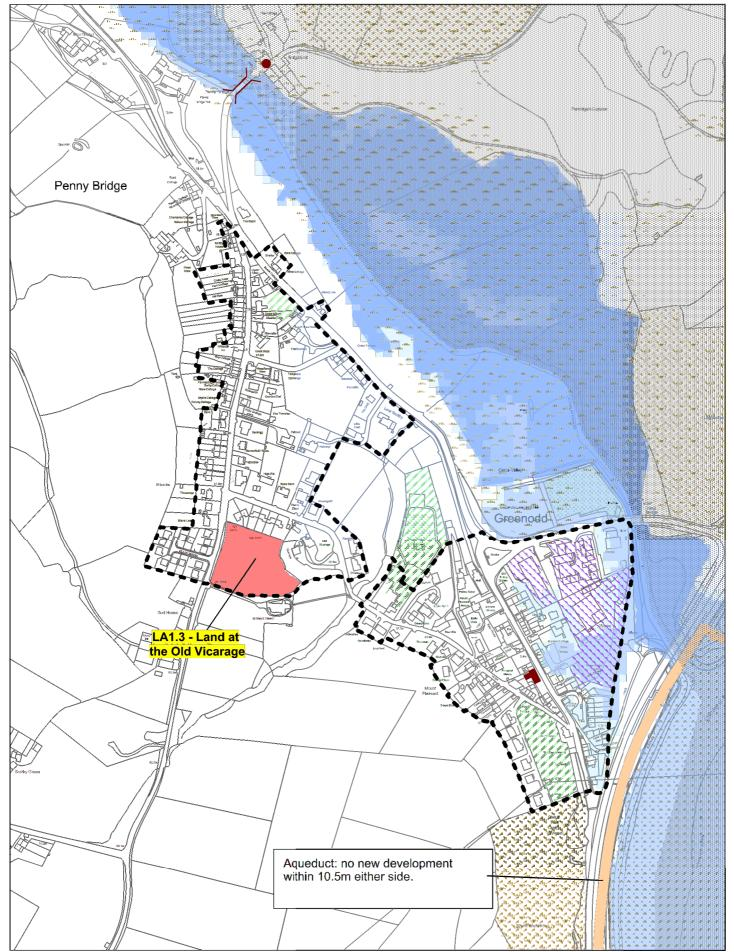




Greenodd & Penny Bridge



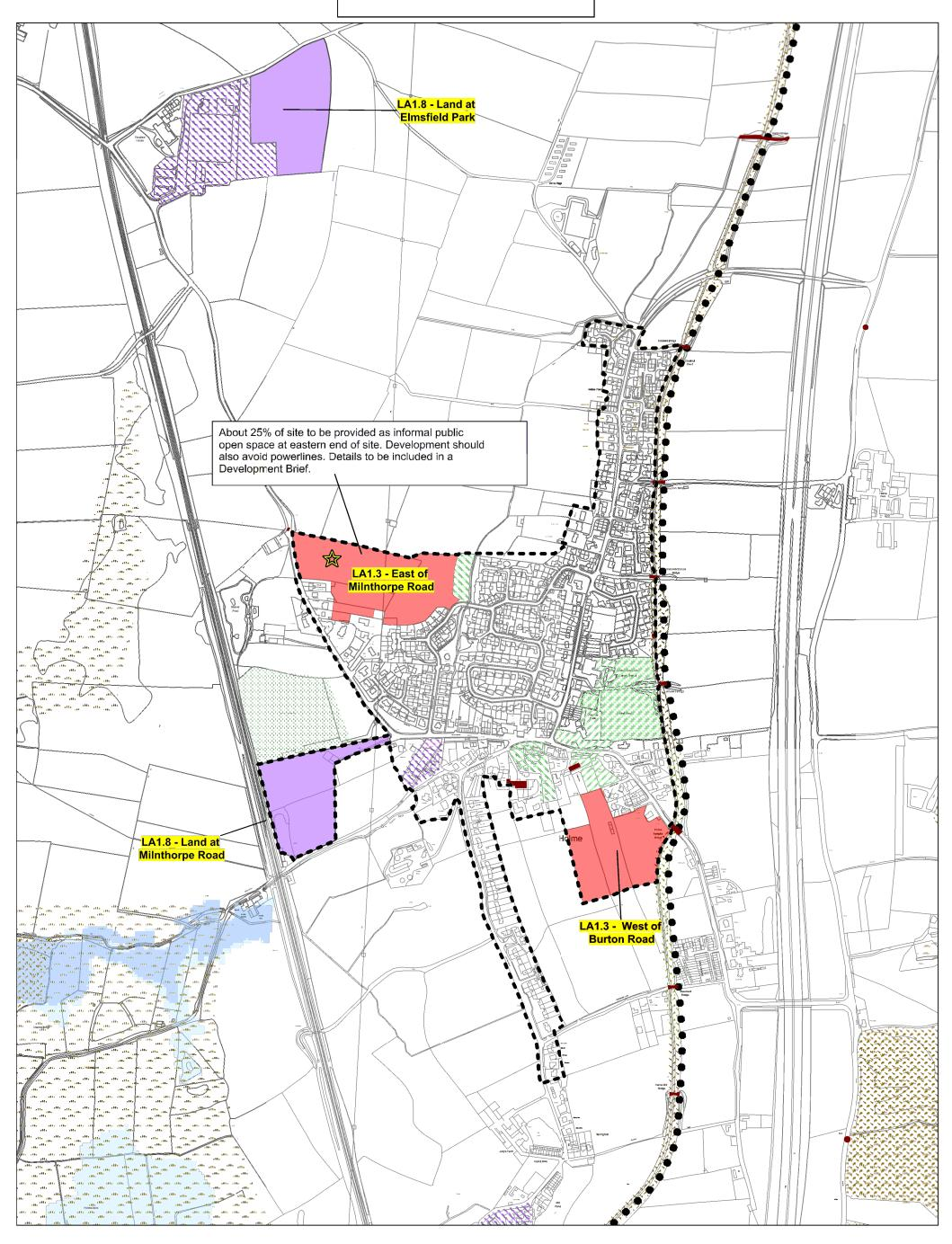




Holme



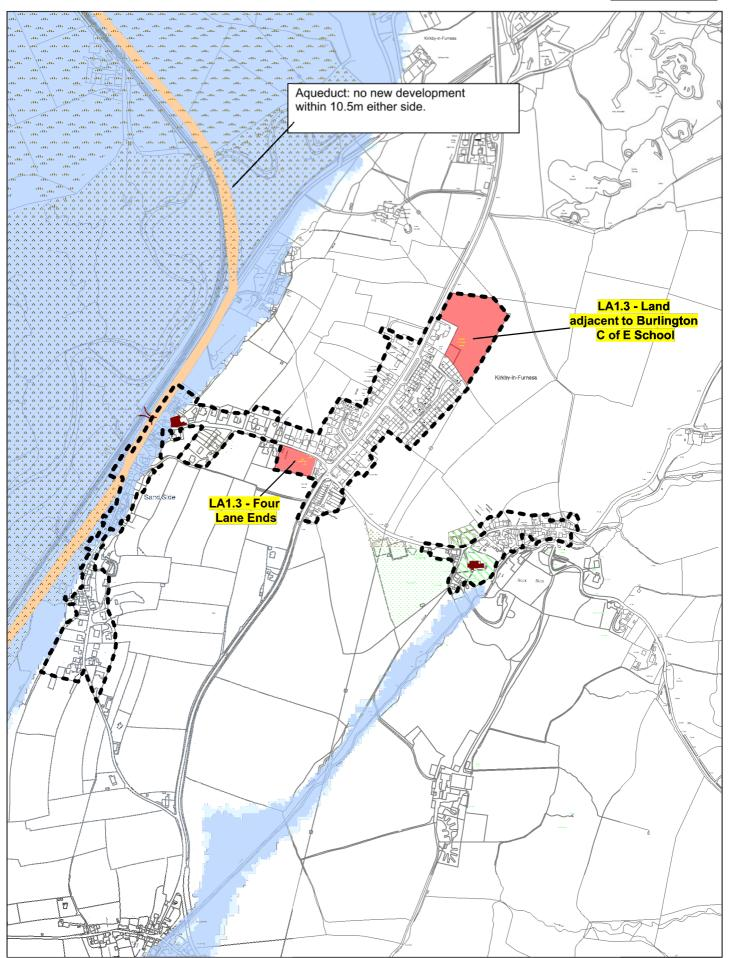




Kirkby in Furness







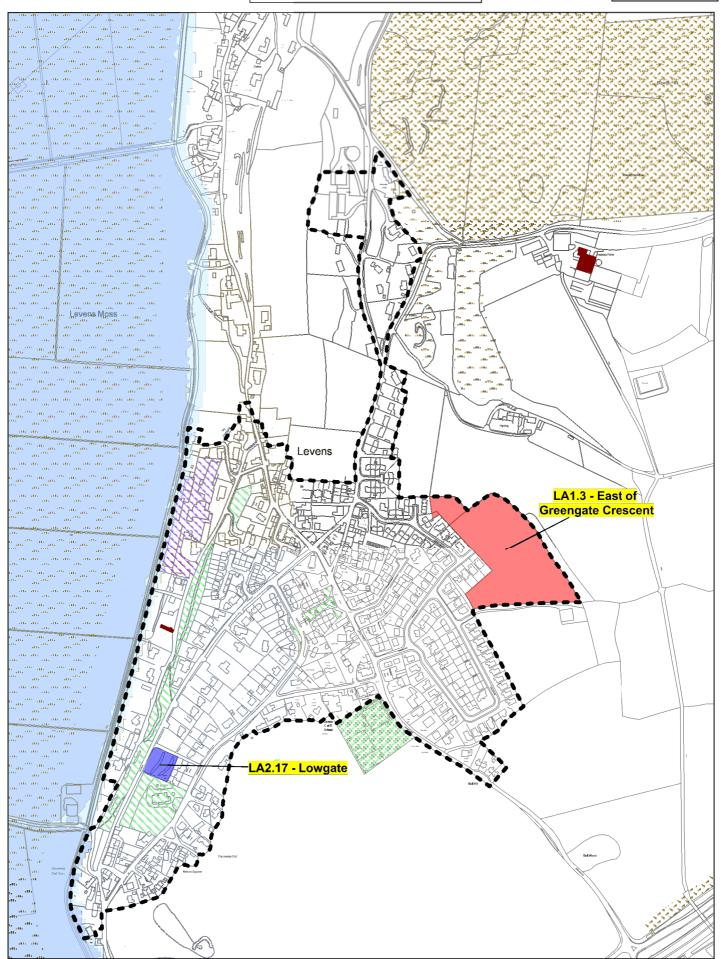
Map 18

17/12/2013

Levens







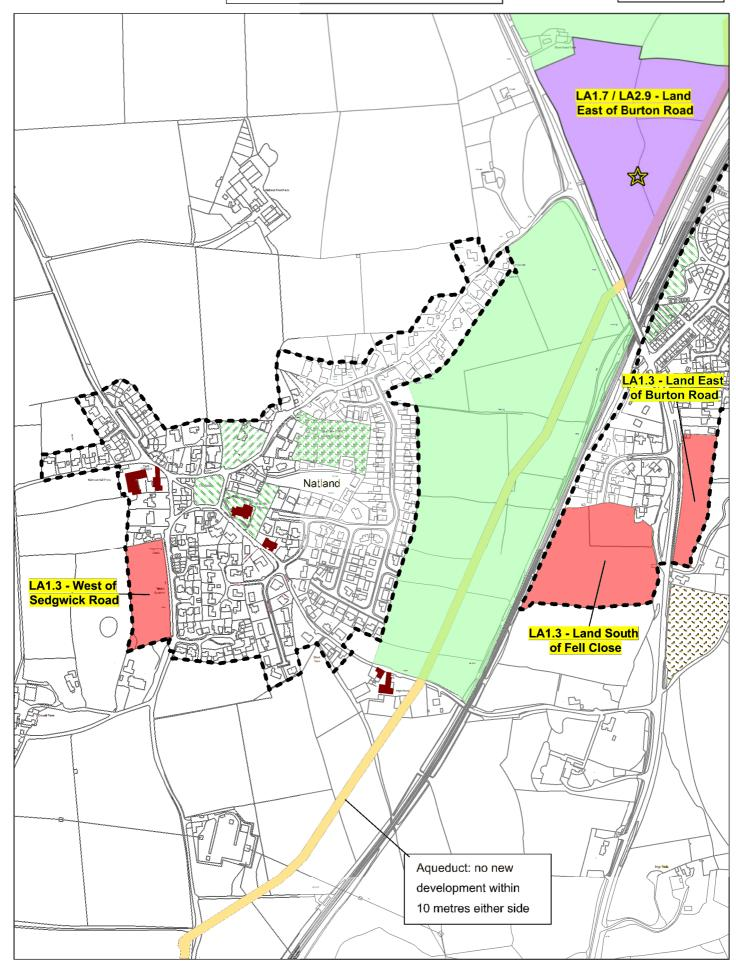
Map 19

17/12/2013

Natland



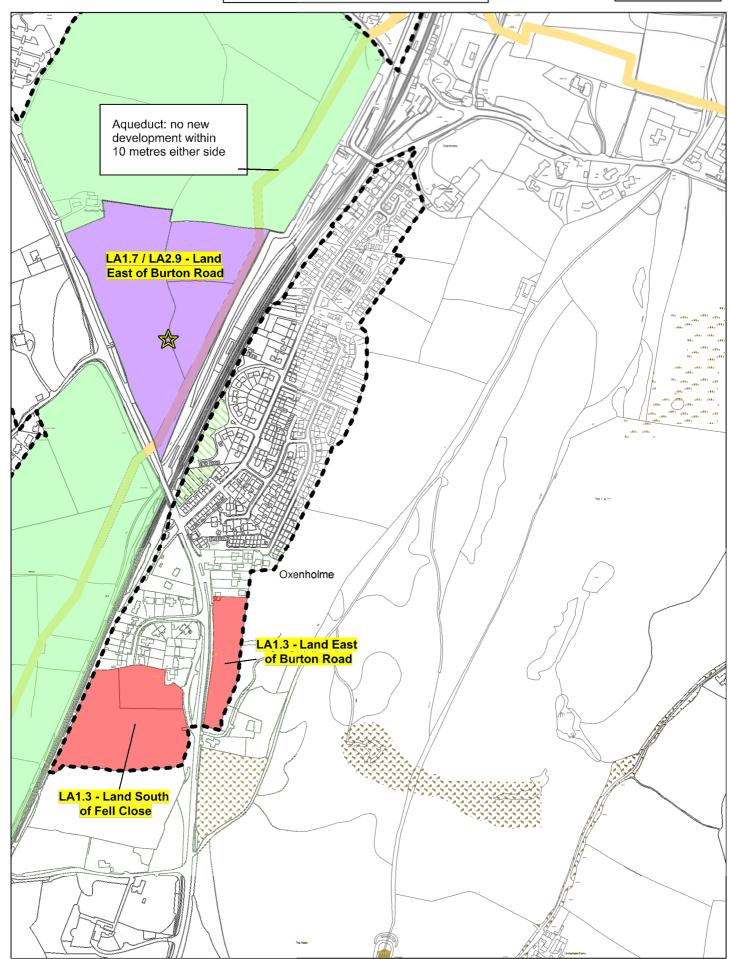




Oxenholme



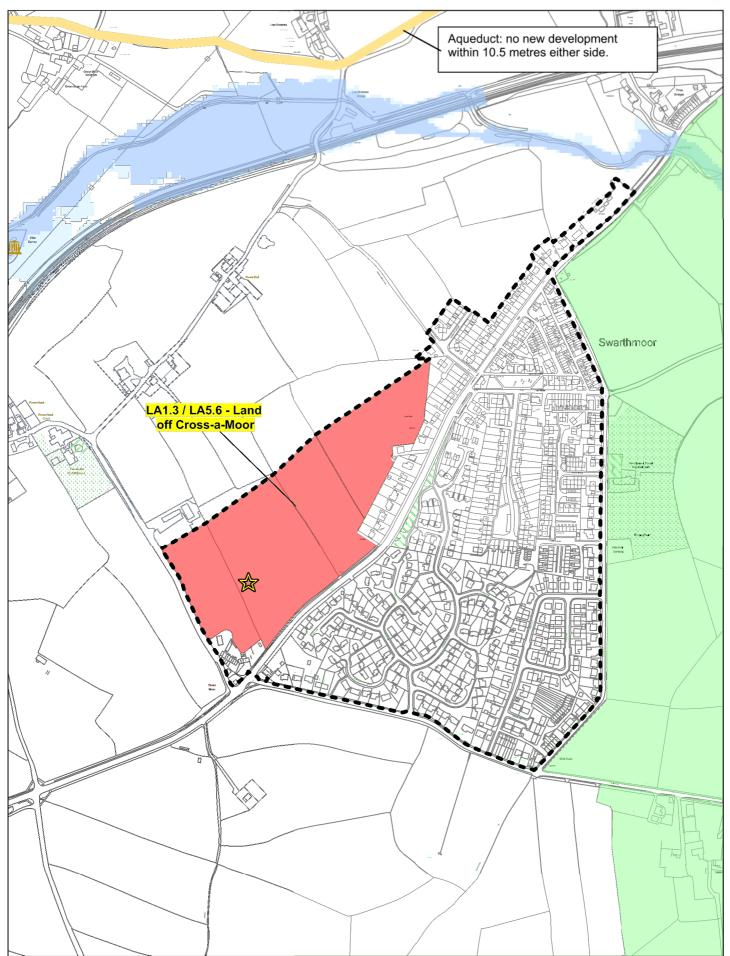




Swarthmoor







Reproduced from the Ordnance Survey mapping permission of the controller of Her Majesty's Stationary Office Crown Copyright. Unauthorised reproduction infringes Crown Copyright and may lead to prosecution or Civil Proceedings. Licence No. 100024277.

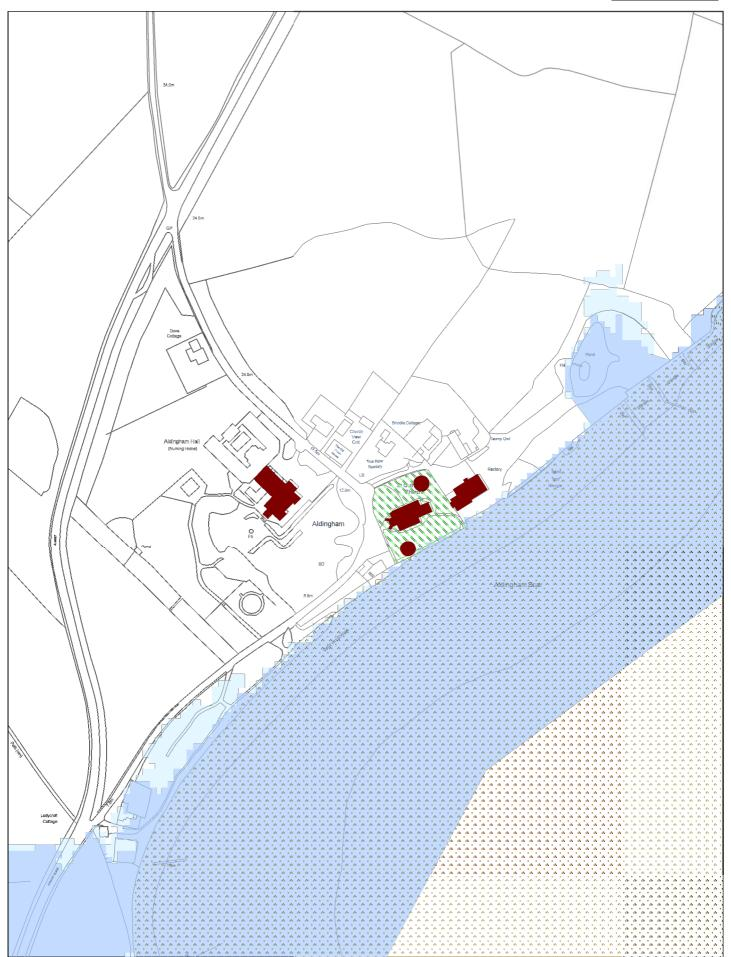
Map 23

17/12/2013

Aldingham





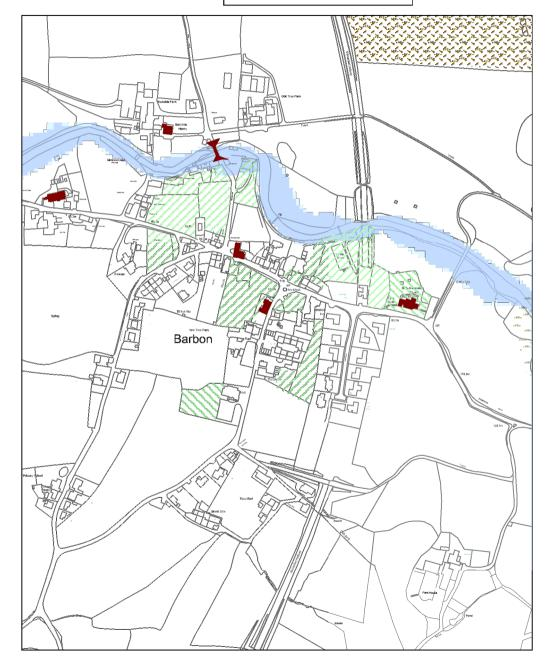


Barbon









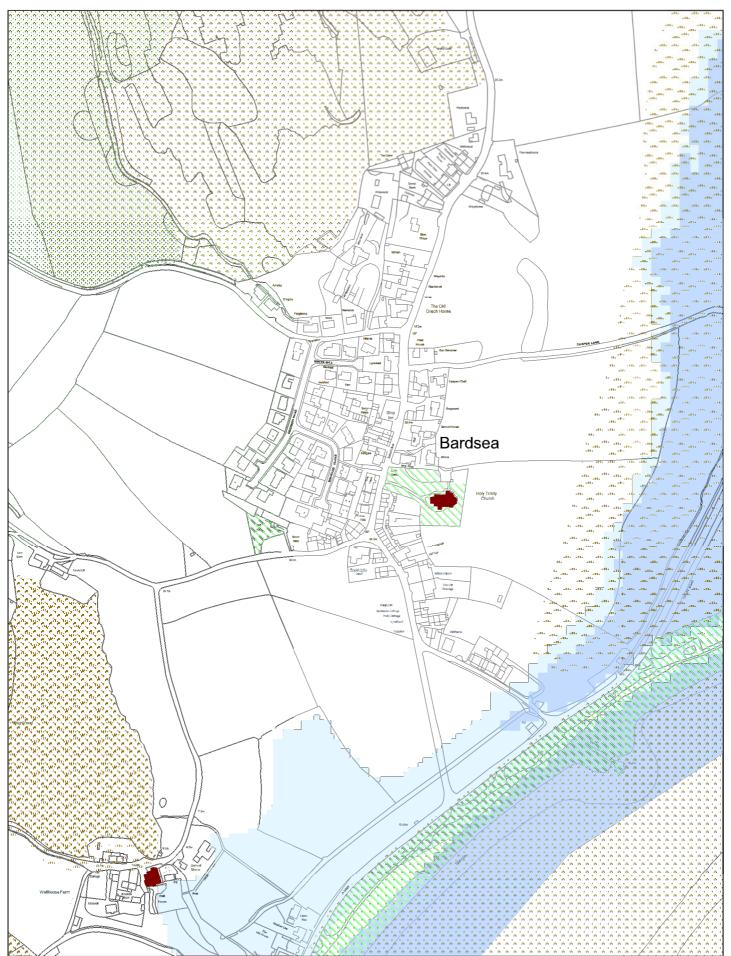


Reproduced from the Ordnance Survey mapping permission of the controller of Her Majesty's Stationary Office Crown Copyright. Unauthorised reproduction infringes Crown Copyright and may lead to prosecution or Civil Proceedings. Licence No. 100024277.

Bardsea







17/12/2013

Baycliff



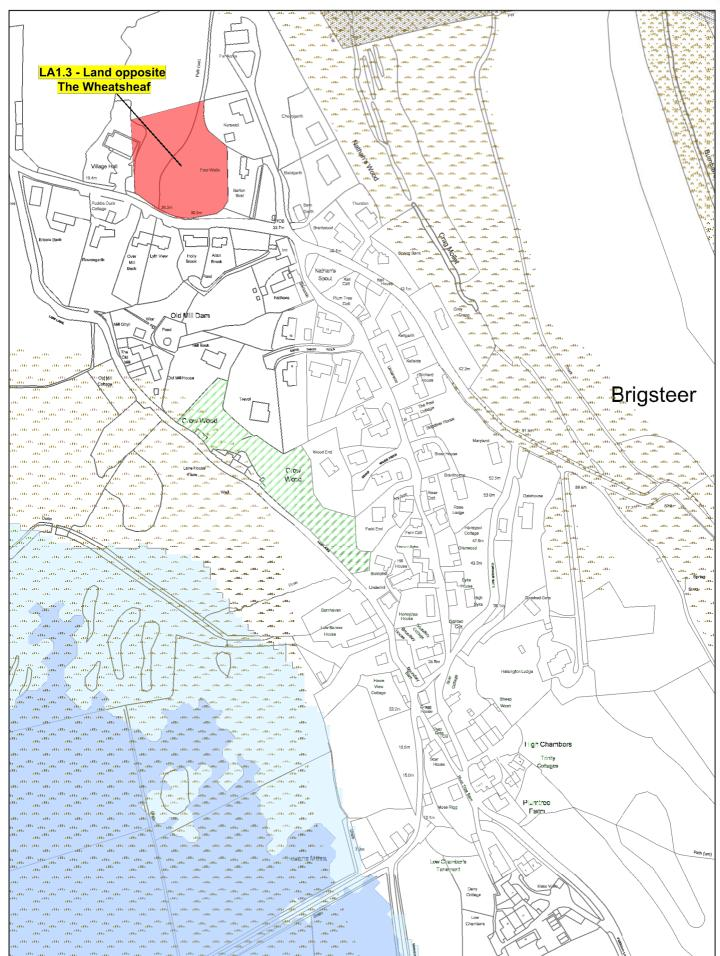




Brigsteer





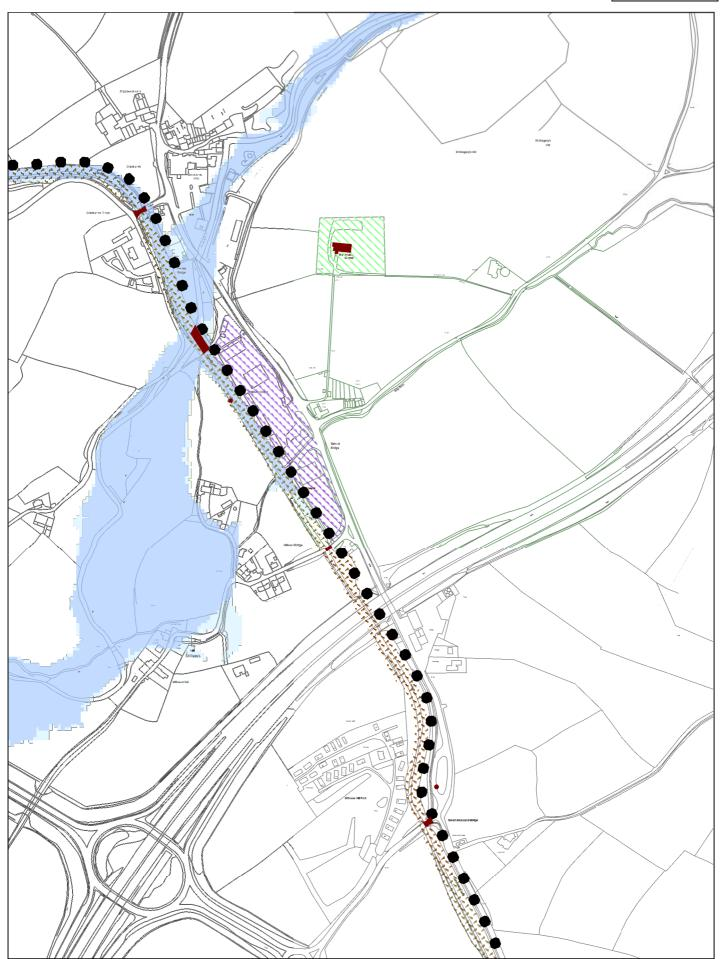


17/12/2013

Crooklands





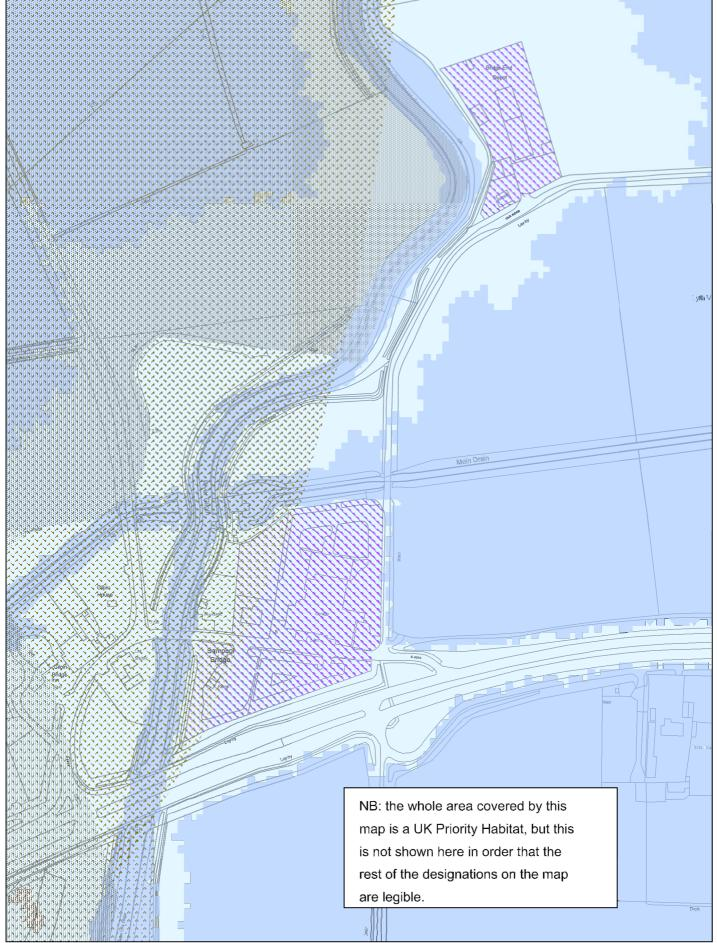


17/12/2013

Gilpin Bridge, near Levens





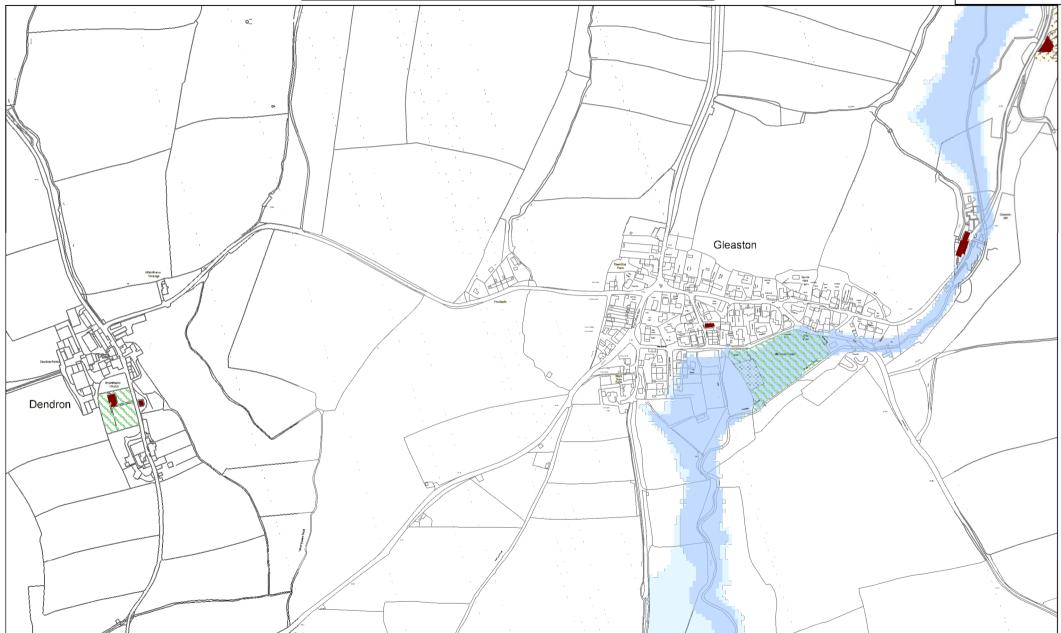


17/12/2013

Gleaston and Dendron







17/12/2013

Grayrigg



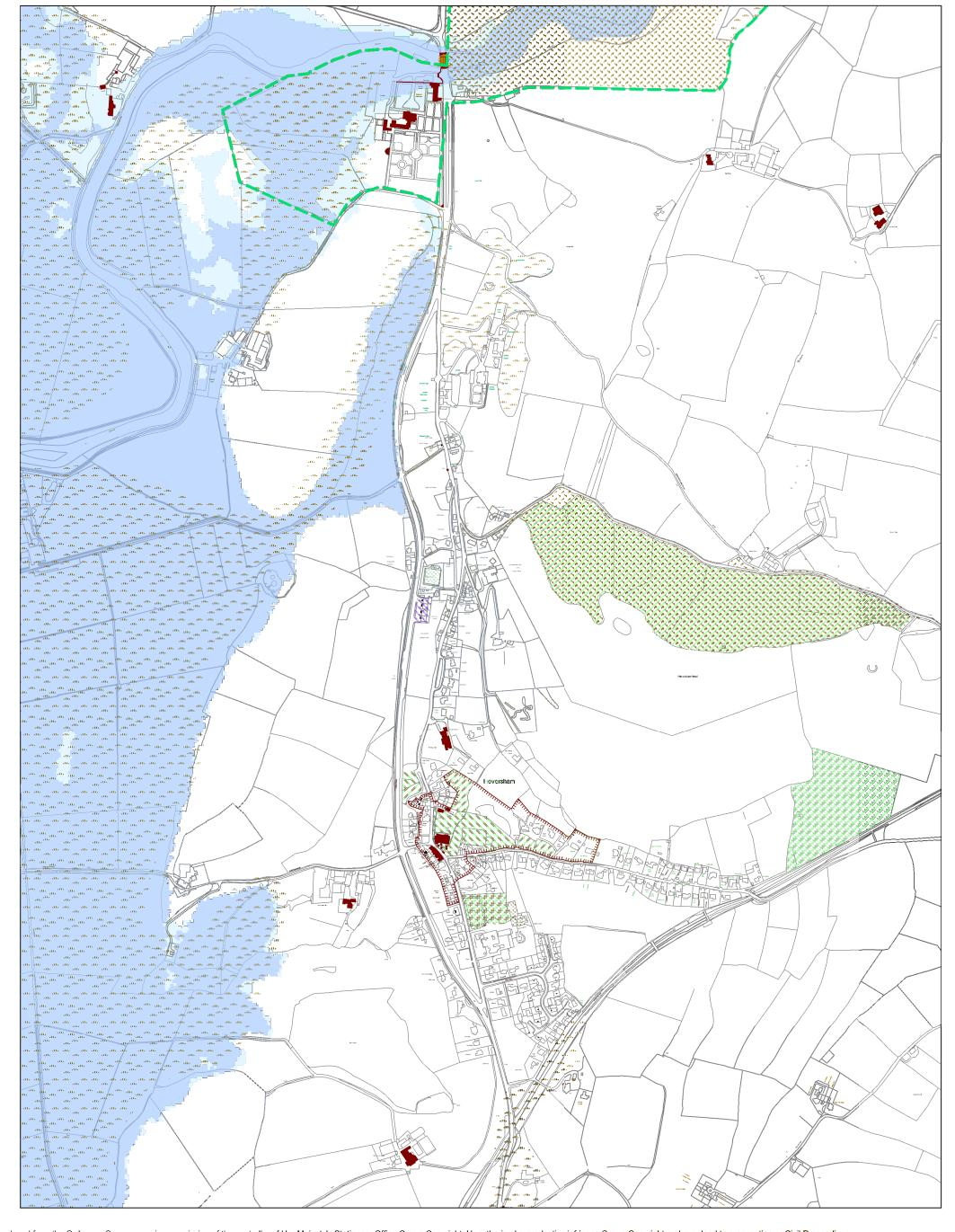




Heversham and Leasgill





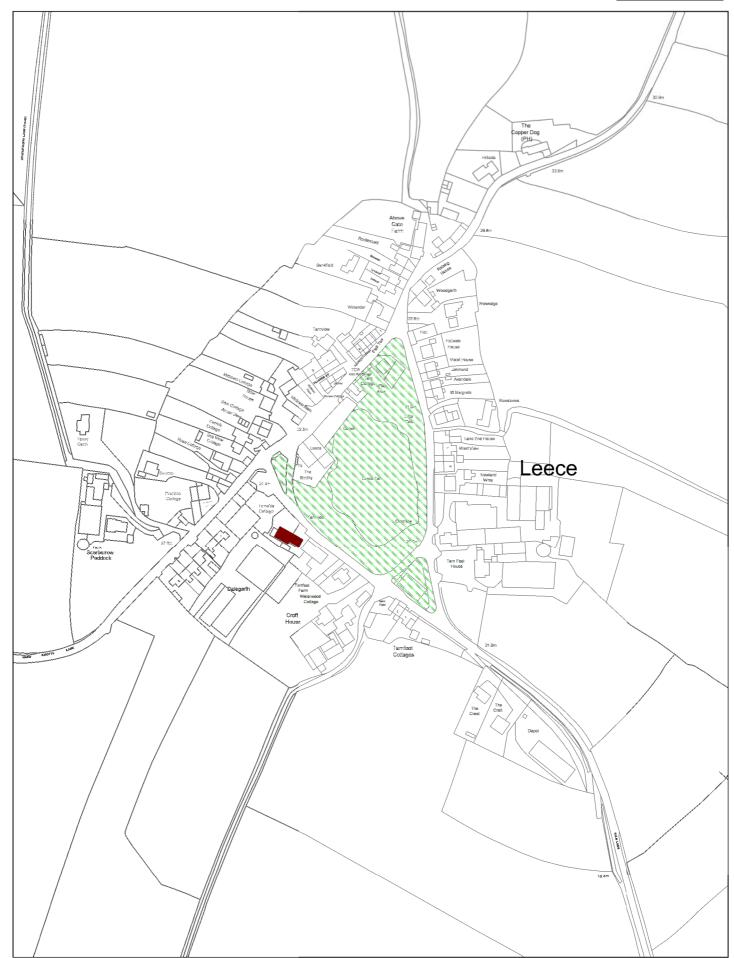


17/12/2013

Leece



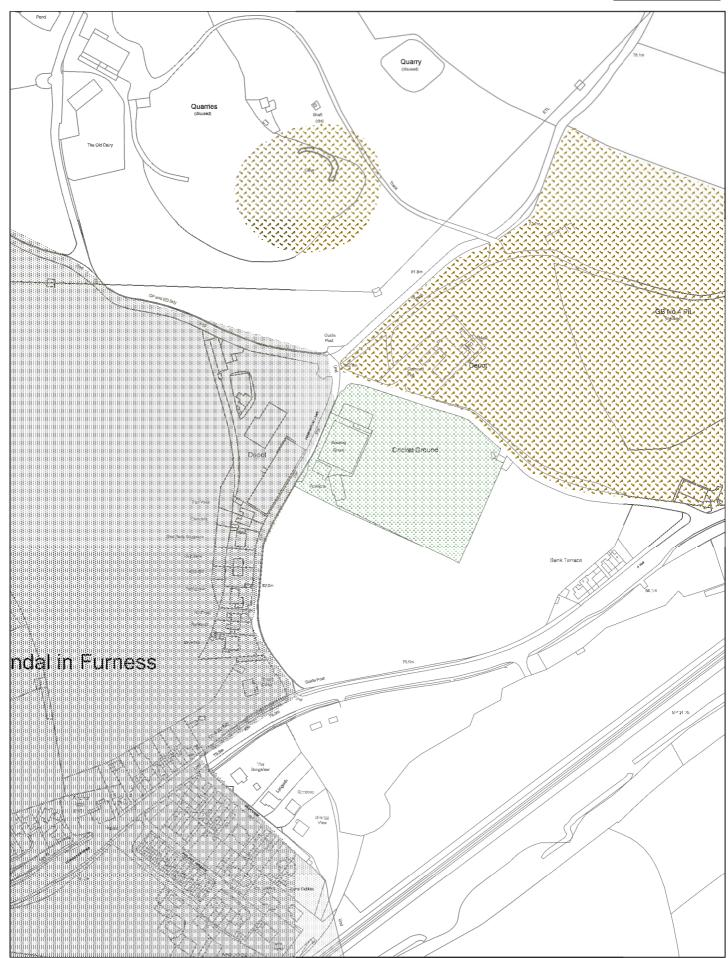




Lindal in Furness





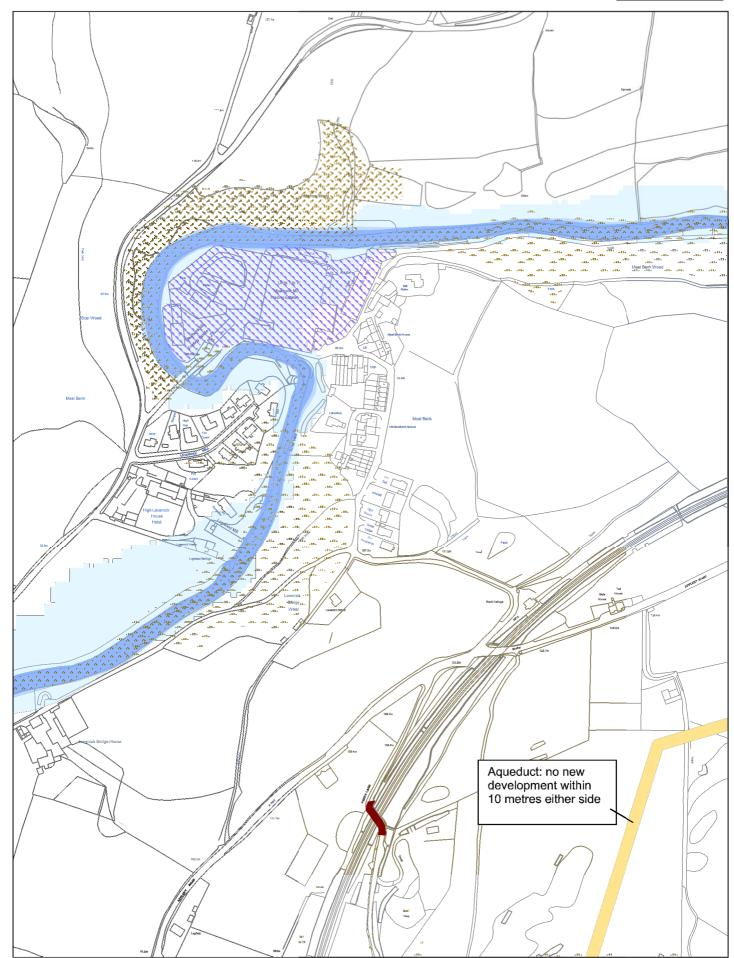


17/12/2013

Meal Bank





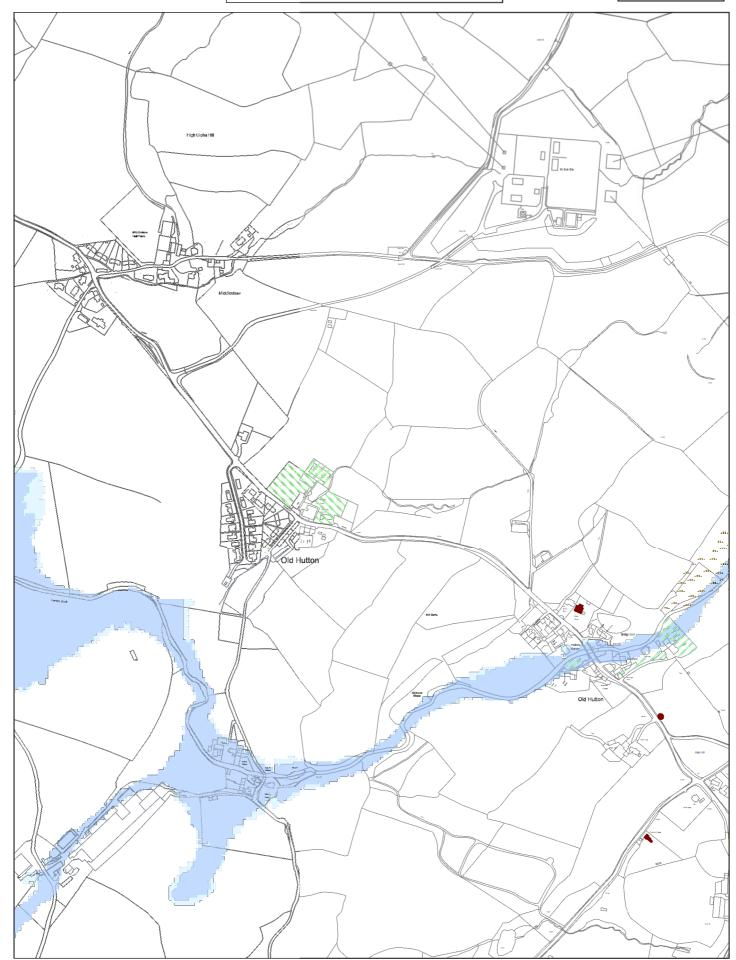


Old Hutton

including Middleshaw and Bridgend







17/12/2013

Scales







17/12/2013

Sedgwick







17/12/2013

Stainton with Adgarley





