### APPENDIX 1 - PROPOSAL MAP AND SETTLEMENT INSET MAPS

### Settlement Inset Map Index

- 00 Key
- 1.1 Kendal North West
- 1.2 Kendal North East
- 1.3 Kendal South East
- 1.4 Kendal South West
- 1.5 Kendal Town Centre
- 2.1 Ulverston North
- 2.2 Ulverston South
- 2.3 Ulverston East
- 2.4 Ulverston Town Centre
- 3.1 Grange over Sands North
- 3.2 Grange over Sands South
- 3.3 Grange over Sands Town Centre
- 4.1 Kirkby Lonsdale
- 4.2 Kirkby Lonsdale Town Centre
- 5.1 Milnthorpe (with Ackenthwaite)
- 5.2 Milnthorpe Village Centre
- 6 Allithwaite
- 7 Arnside \*
- 8 Broughton in Furness
- 9 Burneside
- 10 Burton in Kendal and Clawthorpe
- 11 Cartmel
- 12 Endmoor with Gatebeck
- 13 Flookburgh and Cark
- 14 Great Urswick & Little Urswick
- 15 Greenodd & Penny Bridge
- 16 Holme
- 17 Kirkby in Furness
- 18 Levens
- 19 Natland
- 20 Oxenholme
- 21 Storth & Sandside \*\*
- 22 Swarthmoor

- 23 Aldingham
- 24 Barbon and Casterton
- 25 Bardsea
- 26 Baycliff
- 27 Beetham and Slack Head \*\*\*
- 28 Brigsteer
- 29 Carr Bank \*\*\*\*
- 30 Crooklands
- 31 Gilpin Bridge, near Levens
- 32 Gleaston and Dendron
- 33 Grayrigg
- 34 Heversham and Leasgill
- 35 Leece
- 36 Lindal in Furness
- 37 Meal Bank
- 38 Old Hutton including Middleshaw and Bridge End
- 39 Scales
- 40 Sedgwick
- 41 Stainton with Adgarley

Maps marked with asterisks have been superseded, see below for latest maps:

- \* see AONB DPD Inset Map 1
- \*\* see AONB DPD Inset Map 4
- \*\*\* see AONB DPD Inset Map 2
- \*\*\*\* see AONB DPD Policies Map

Available at www.southlakeland.gov.uk/aonb-dpd and at select inspection points.

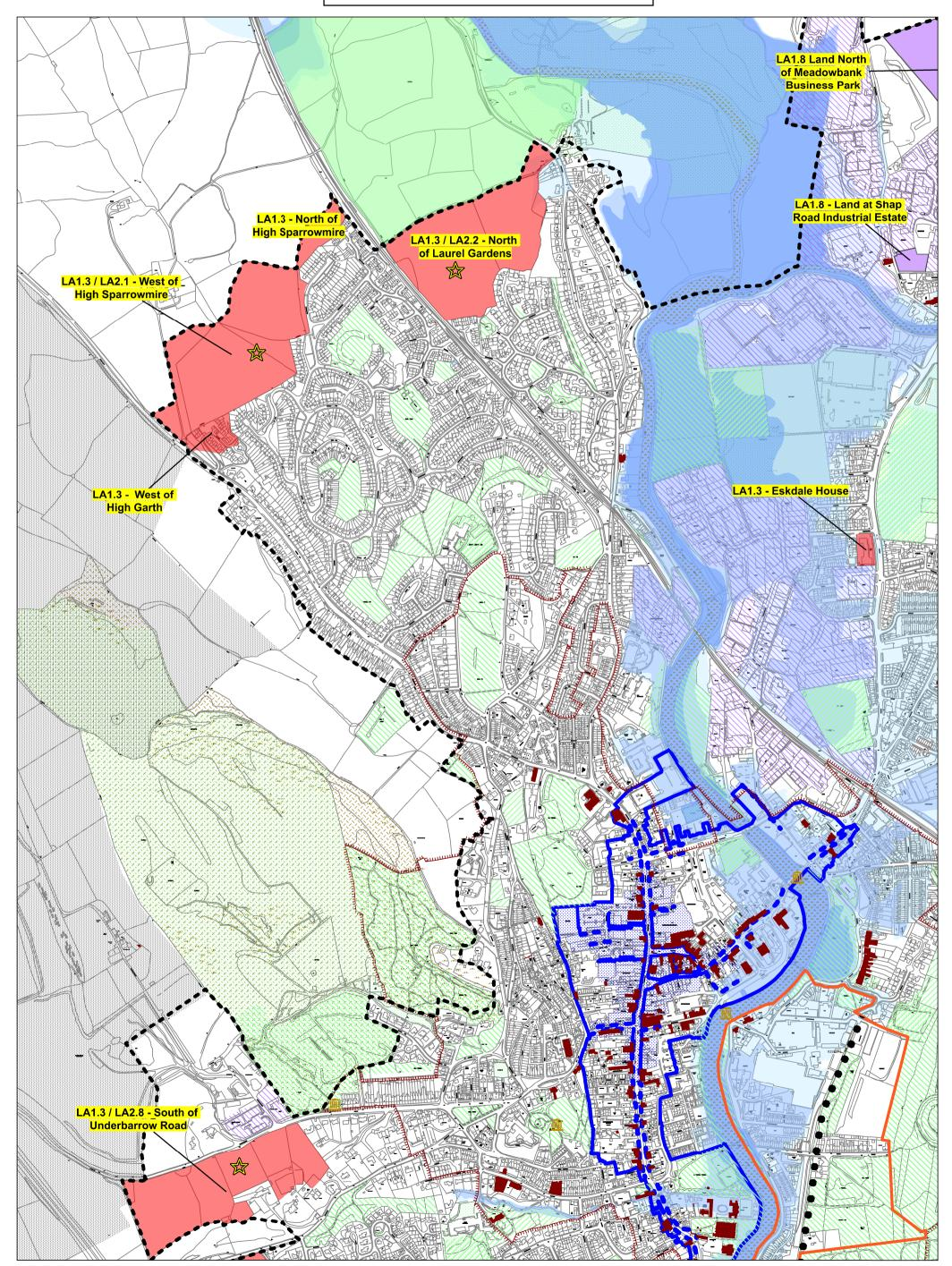
Key	
Land A	Allocated for Development
	Housing Allocation
	Employment allocation Development Brief required for site
	Mixed use allocation Broad location for housing
	Site for other uses () Broad location for employment
523	Development boundary
Land to be Safeguarded	
	Green gap
11111.	Public open space Neighbourhood Plan Local Green Space
/////	Amenity open space (no public access)
	Outdoor sports facilities
	Historic Parks and Gardens
11111.	Existing employment site
••	Protected route of Lancaster Canal
Enviro	onment and Heritage Designations
Ē	Conservation Area
	Listed Building
	ory Nature Conservation Sites (SSSI, SAC/SPA, RAMSAR, UK Nature Reserves and LPOs)
	tatutory - Other Recognised Biodiversity Sites / Areas of Interest (RIGS, County Wildlife Sites and Verges)
an an an an an	UK Priority Habitats
	AONB (see AONB DPD Policies map)
	Scheduled Ancient Monument
Flood Risk Zones Note: Flood risk Zones are updated quarterly. See www.environment-agency.co.uk for details.	
	Zone 2: Medium probability
	Zone 3a: High probability
	Zone 3b: Functional floodplain
Retail	
	Primary frontages
	Secondary frontage
	Primary shopping areas
	Town Centre Boundary
Other	Laka District or Verkehire Delee National Bark
recere	
	Extended areas of the National Parks August 2016 Saved Local Plan policies in the 'old' South Lakeland Local Plan 2006 apply in these areas
	until replaced by Lake District or Yorkshire Dales National Park Local Plans.
	Outside South Lakeland District Kendal Canal Head Area
	Neighbourhood Area Boundary for Neighbourhood Plan

Map 1.1

August 2019

### **Kendal North West**



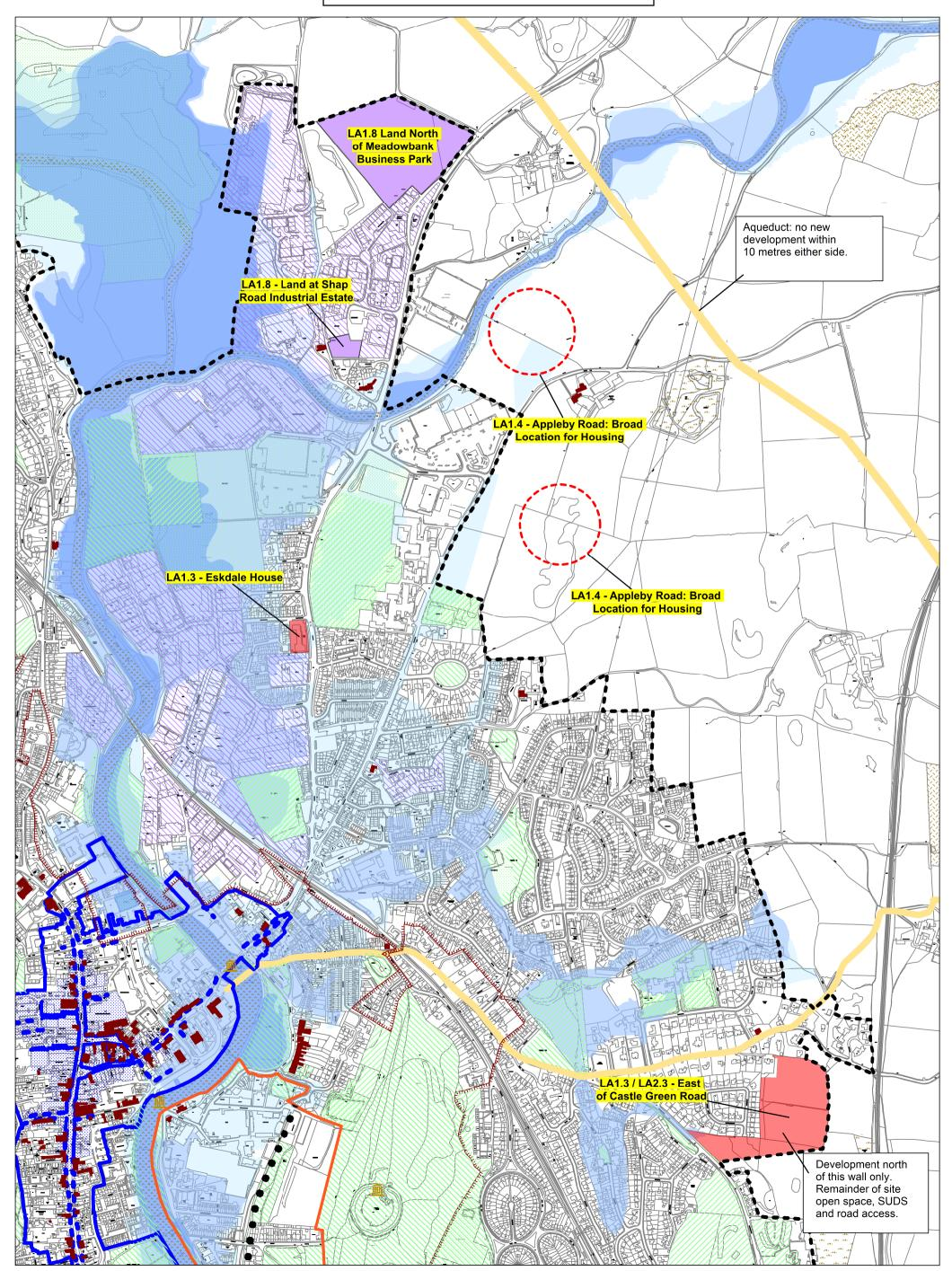


Map 1.2

August 2019

### **Kendal North East**



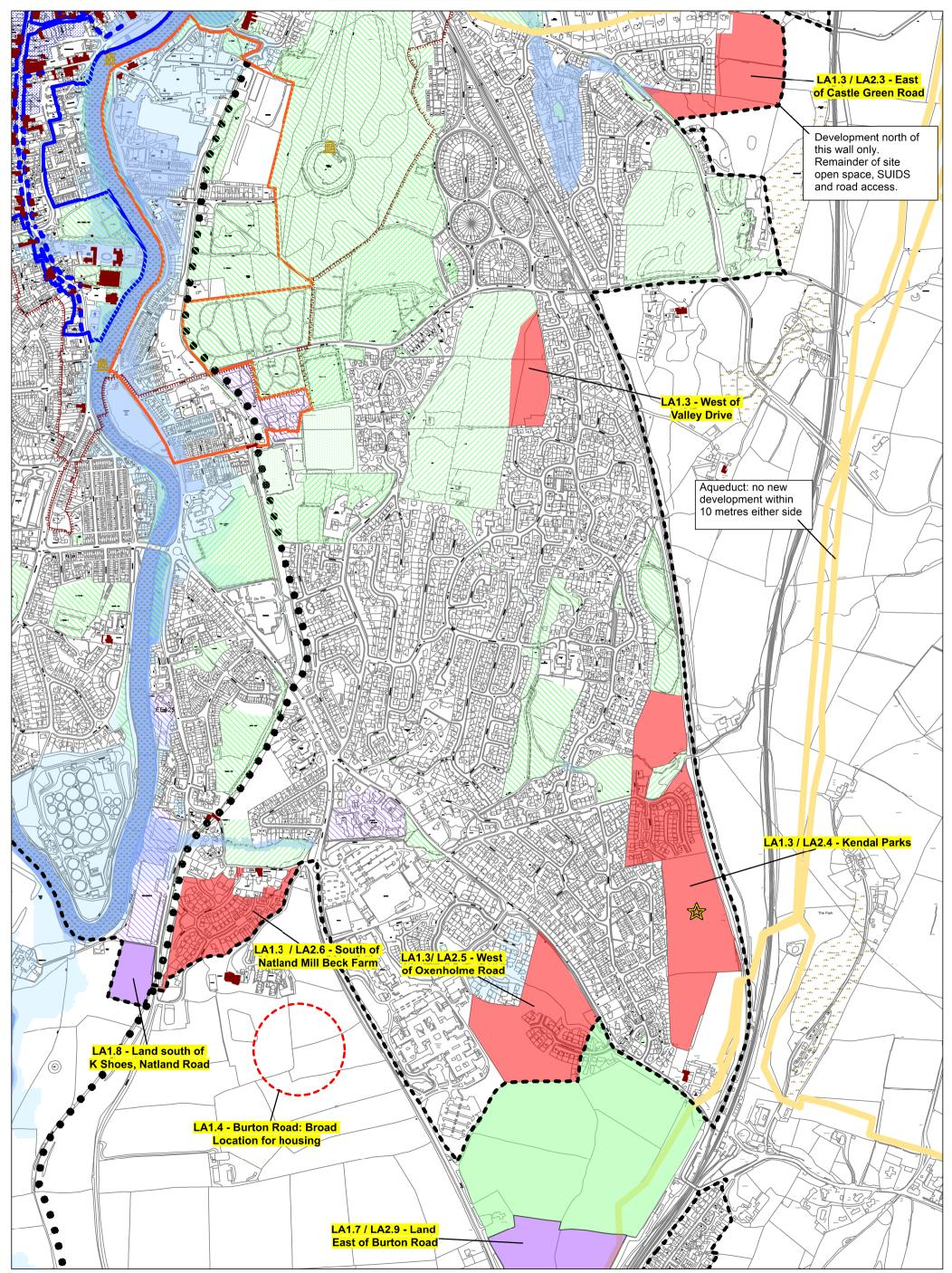


Map 1.3

August 2019

### **Kendal South East**

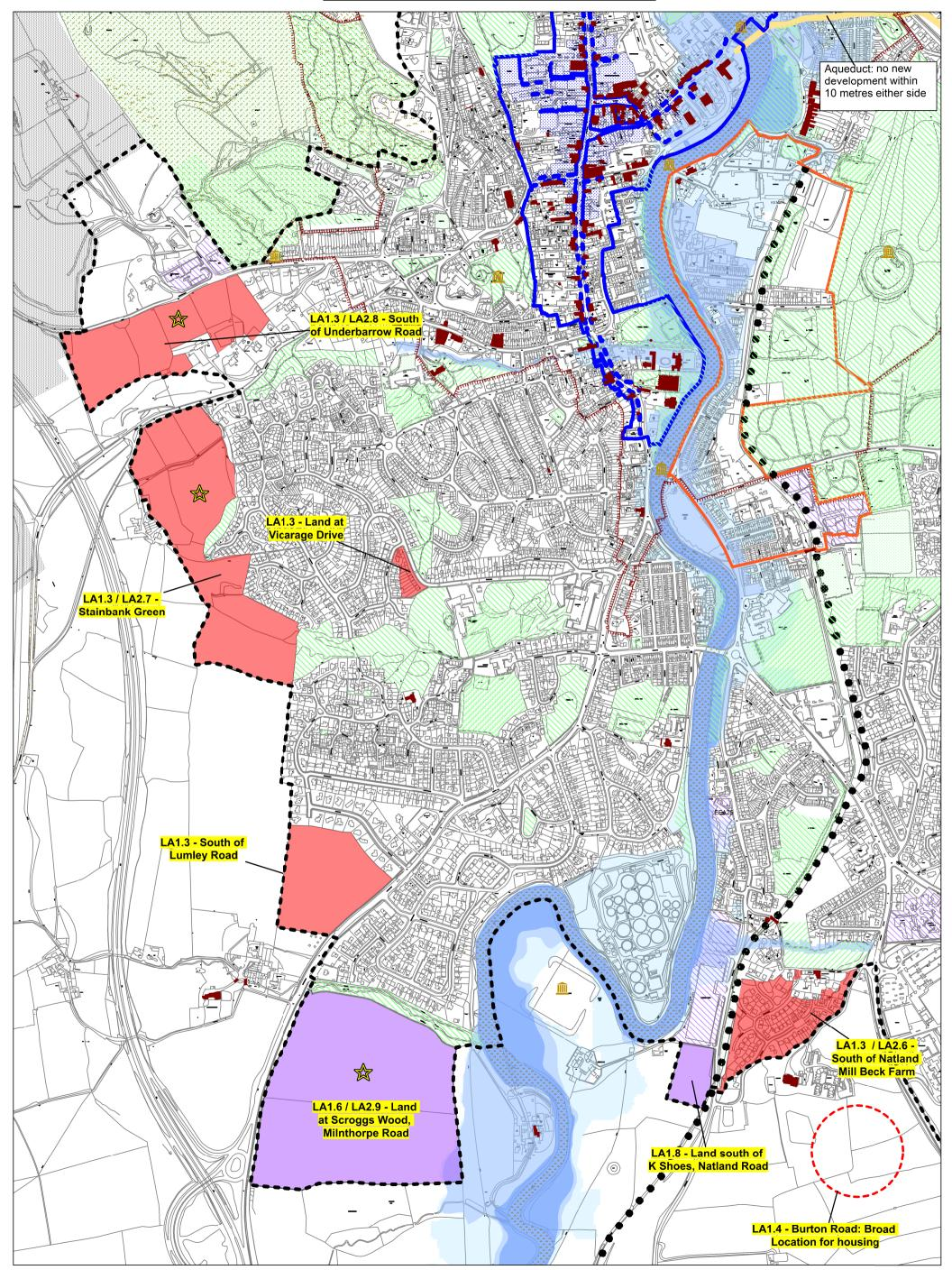


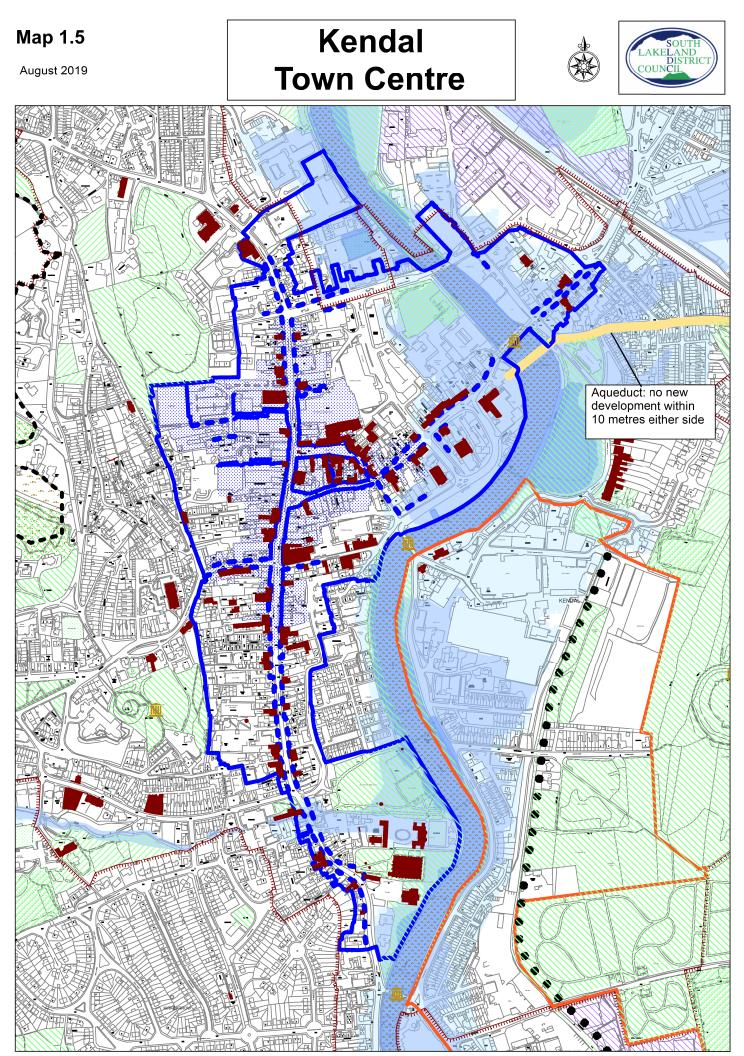


August 2019

### **Kendal South West**







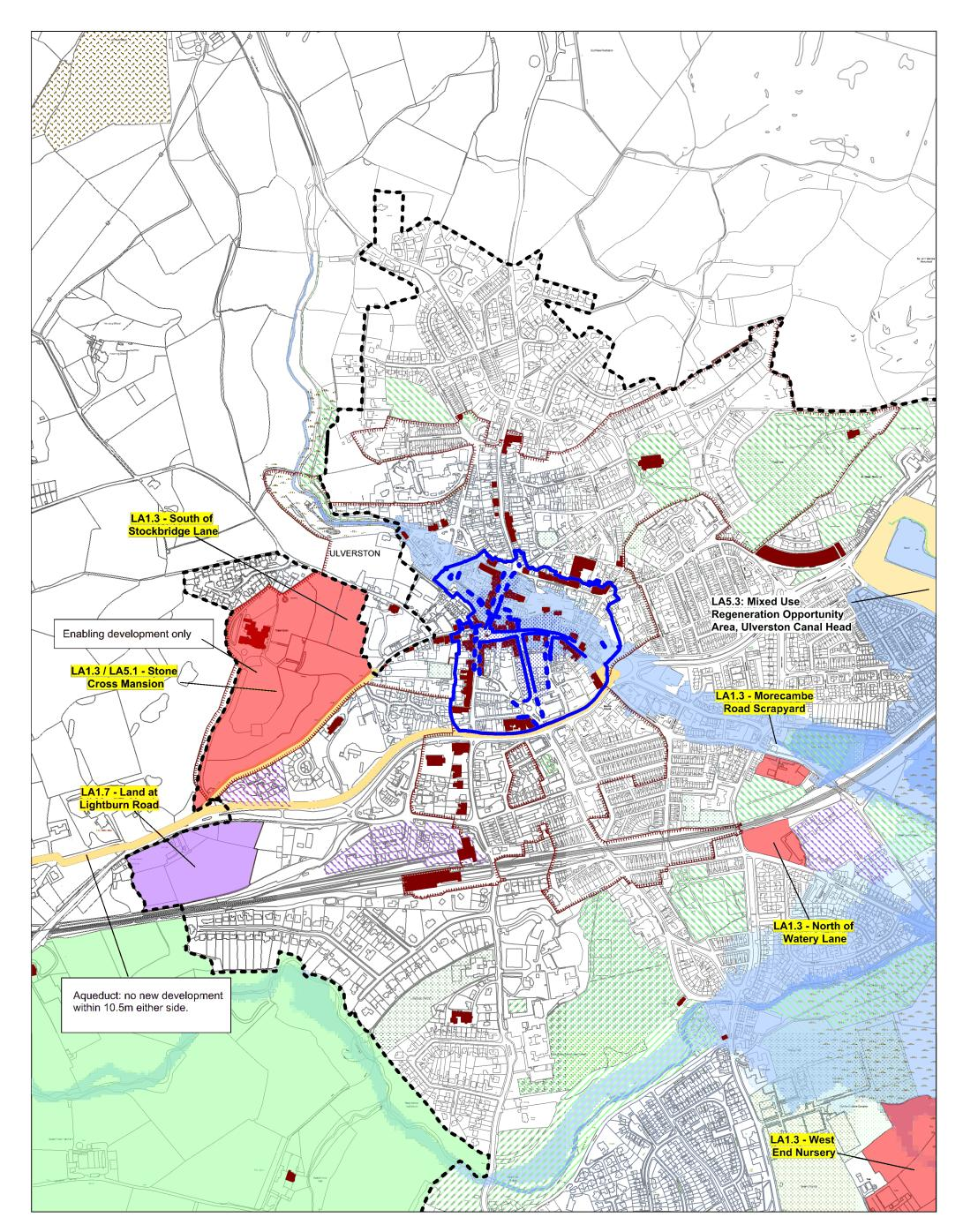
Reproduced from the Ordnance Survey mapping permission of the controller of Her Majesty's Stationery Office Crown Copyright. Unauthorised reproduction infringes Crown Copyright and may lead to prosecution or Civil Proceedings. Licence No. 100024277.

Map 2.1

### **Ulverston North**



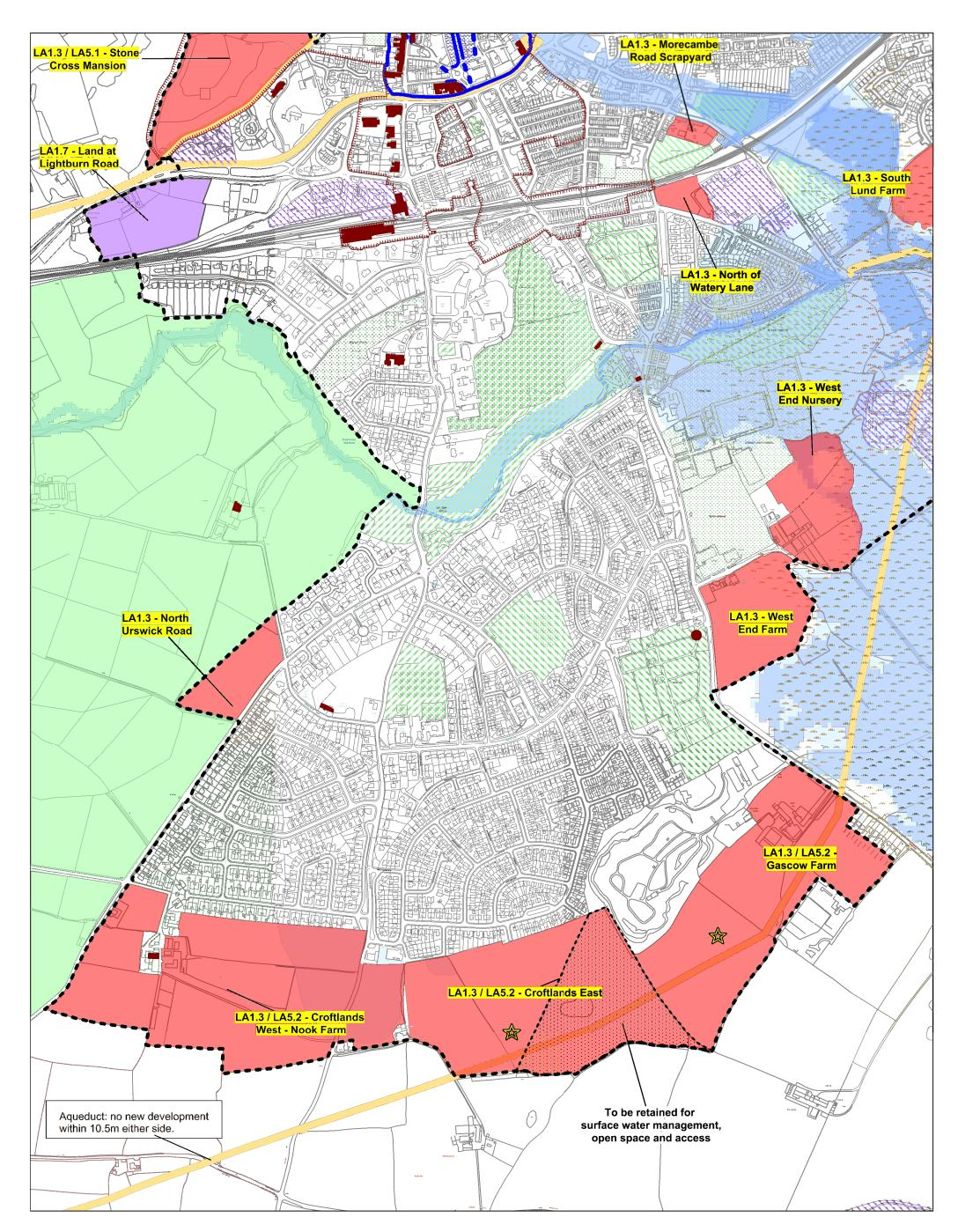
17/12/2013



Map 2.2



17/12/2013

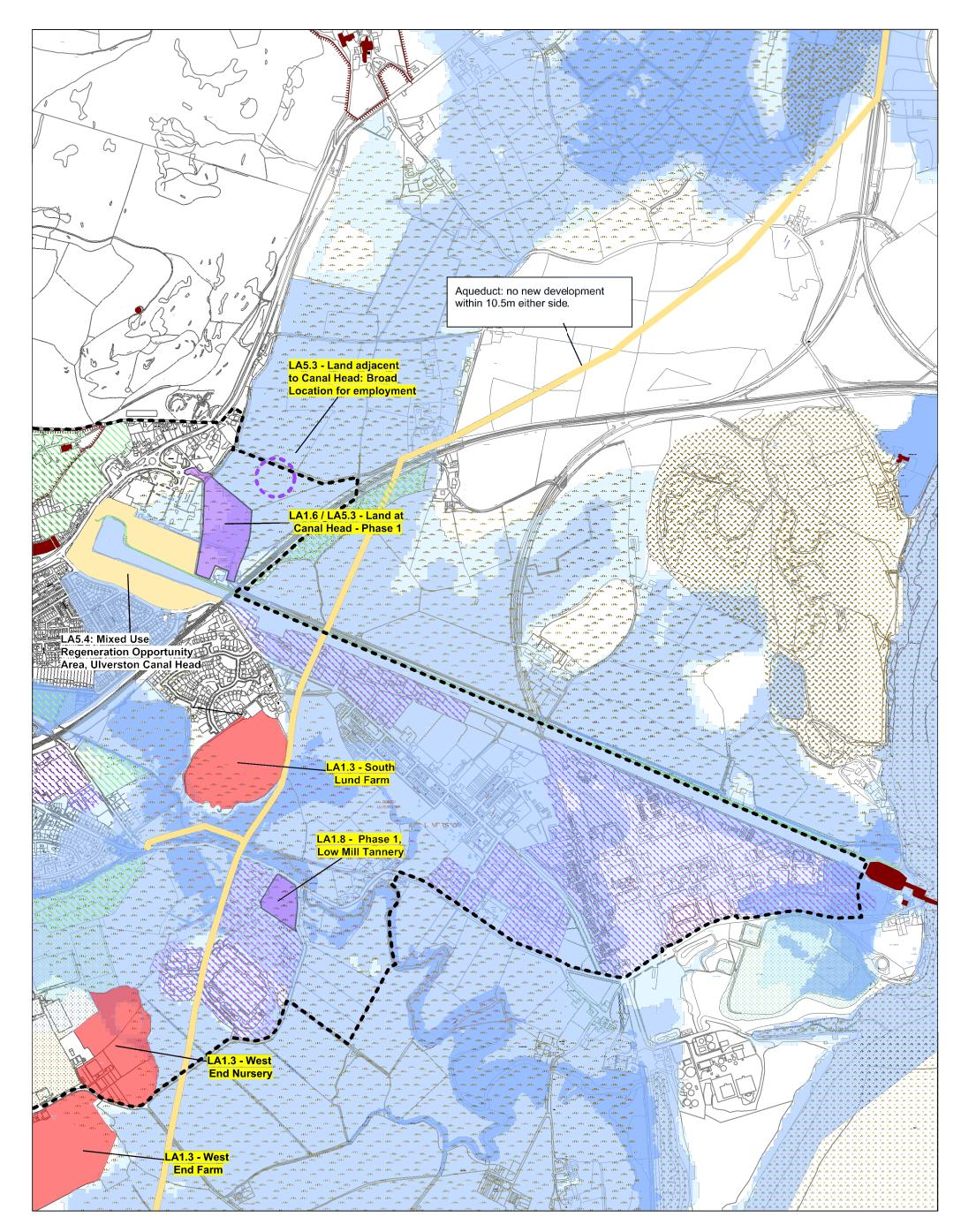


Map 2.3

17/12/2013

### **Ulverston East**



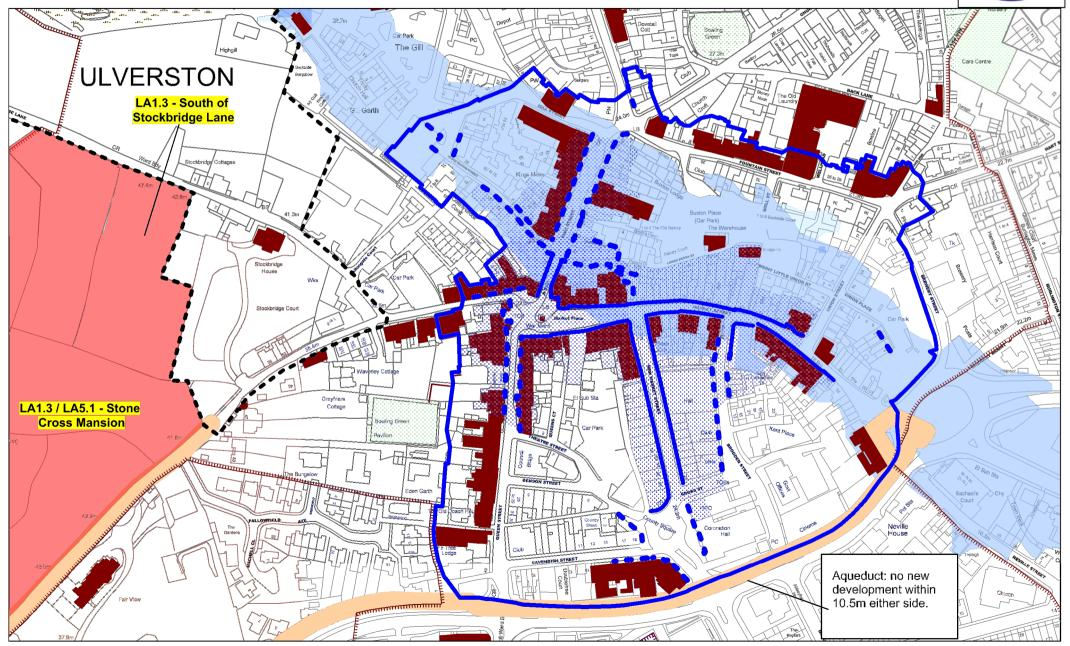


Map 2.4

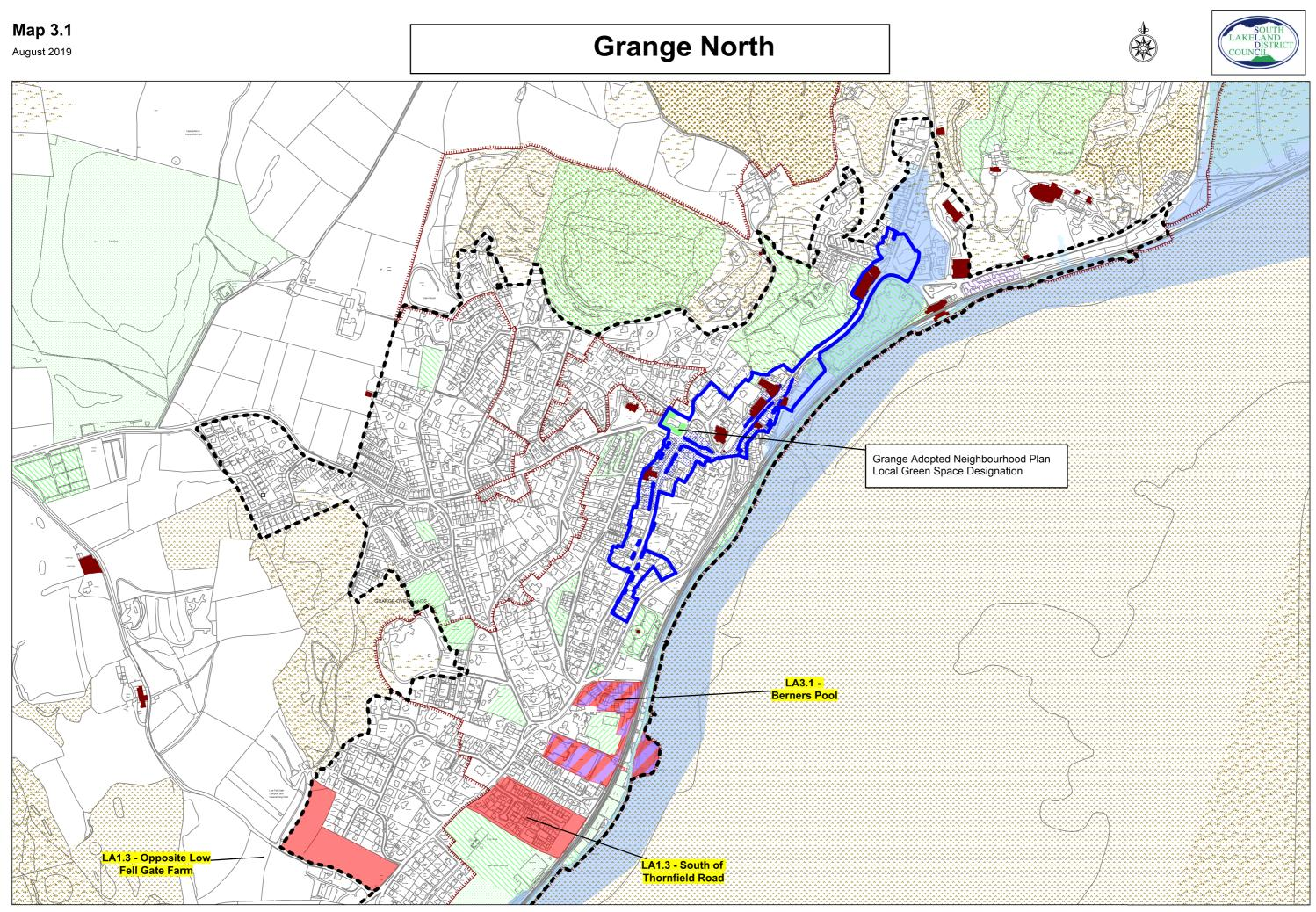
17/12/2013

### **Ulverston Town Centre**

DISTRI



Reproduced from the Ordnance Survey mapping permission of the controller of Her Majesty's Stationary Office Crown Copyright. Unauthorised reproduction infringes Crown Copyright and may lead to prosecution or Civil Proceedings. Licence No. 100024277.



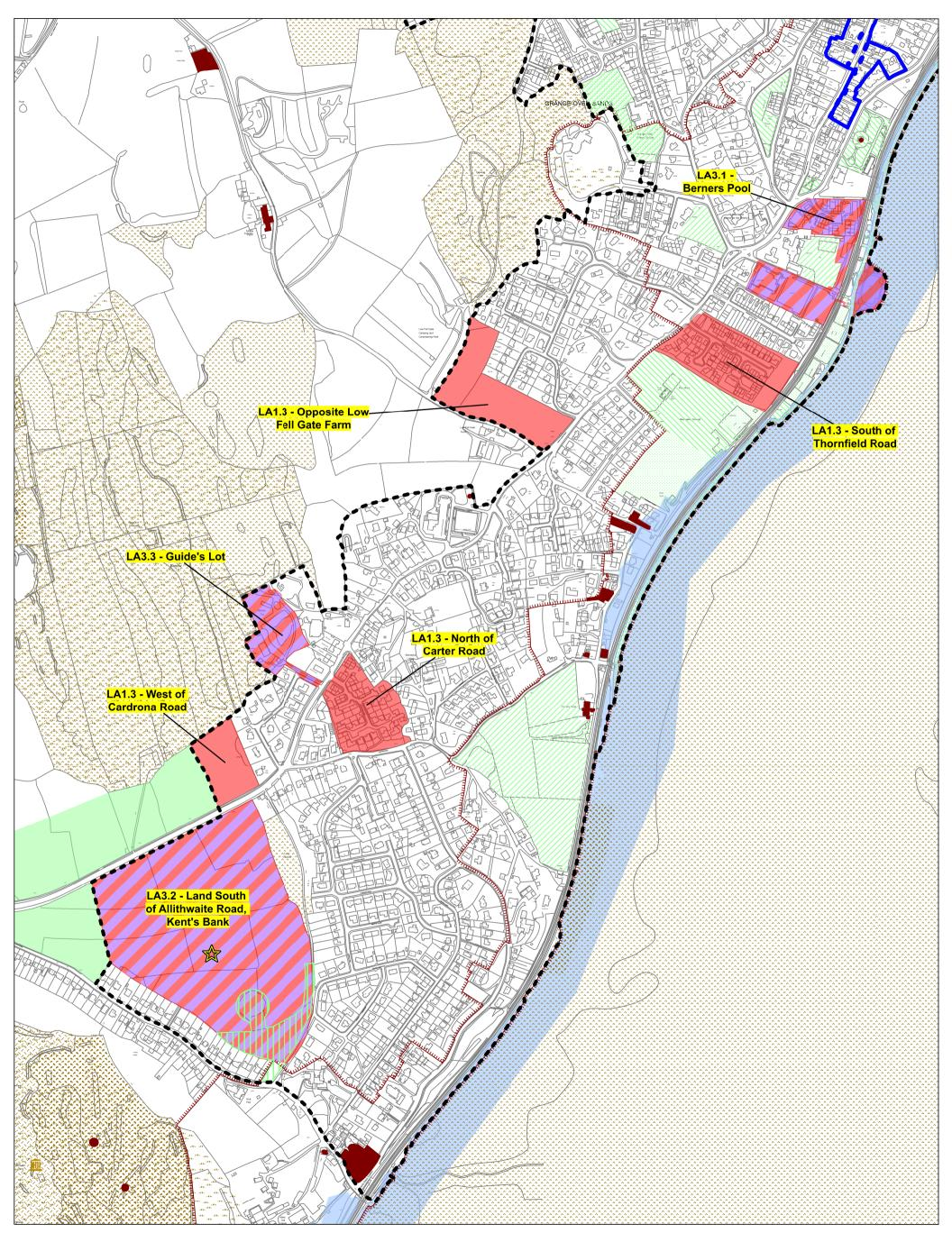
Reproduced from the Ordnance Survey mapping permission of the controller of Her Majesty's Stationery Office Crown Copyright. Unauthorised reproduction infringes Crown Copyright and may lead to prosecution or Civil Proceedings. Licence No. 100024277.

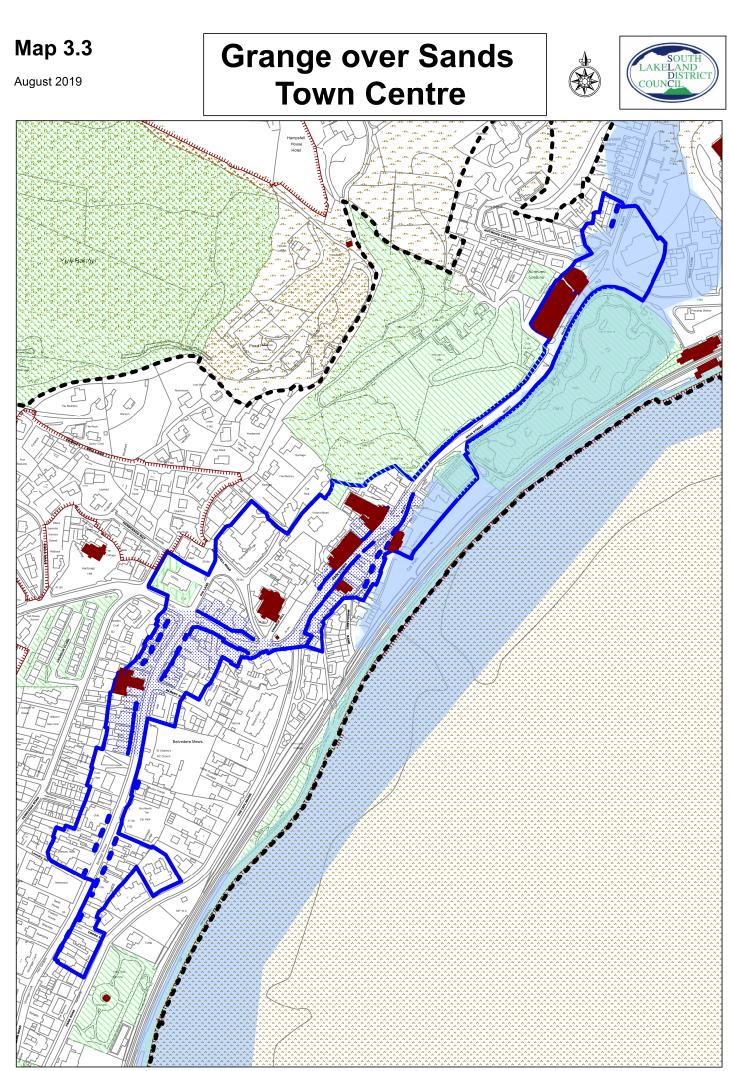
Map 3.2

### **Grange South**

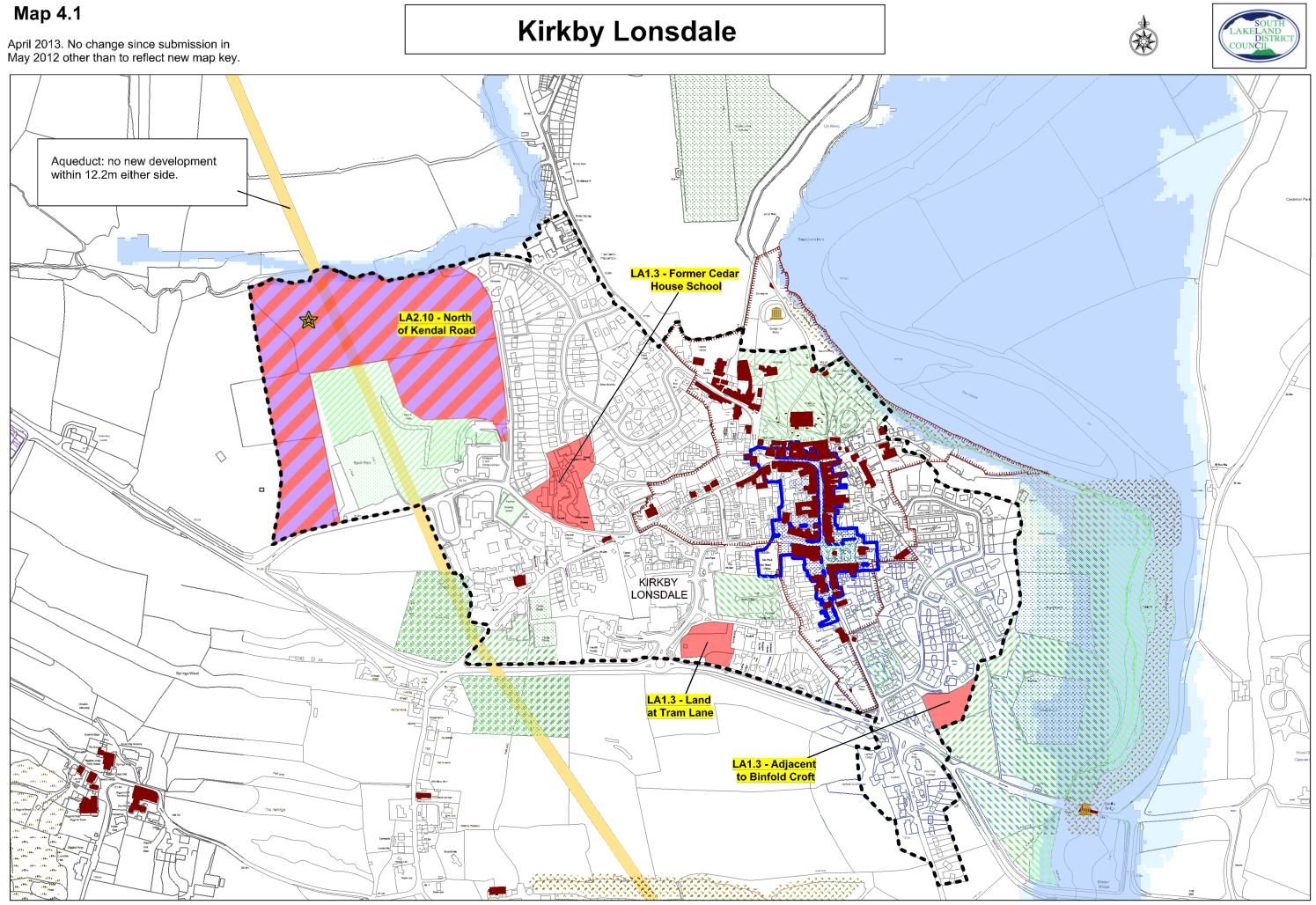


August 2019





Reproduced from the Ordnance Survey mapping permission of the controller of Her Majesty's Stationary Office Crown Copyright. Unauthorised reproduction infringes Crown Copyright and may lead to prosecution or Civil Proceedings. Licence No. 100024277.



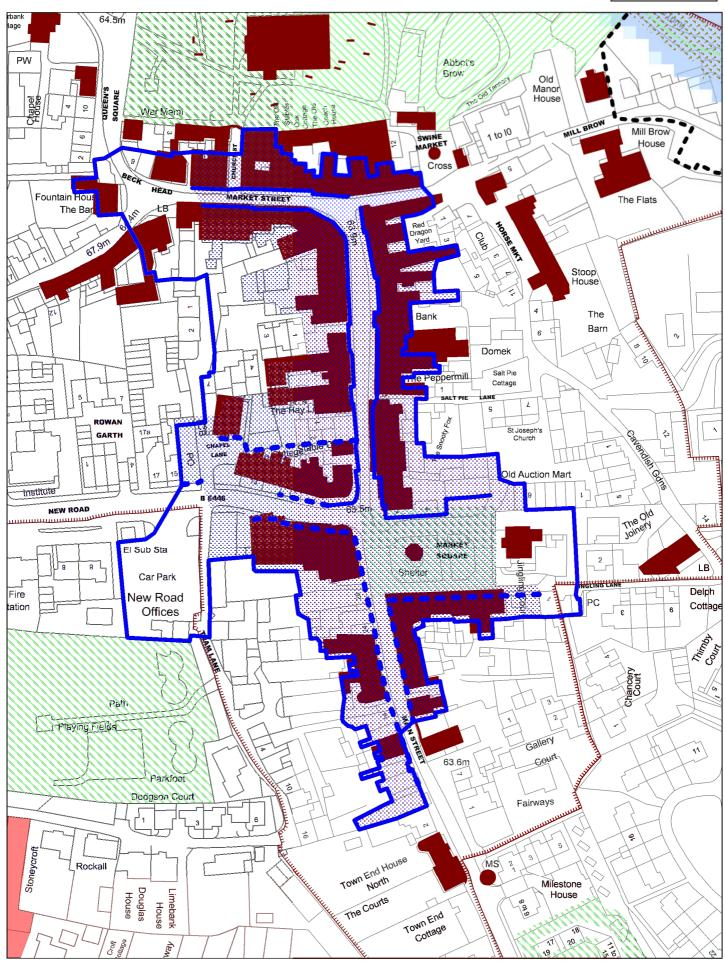
Reproduced from the Ordnance Survey mapping permission of the controller of Her Majesty's Stationary Office Crown Copyright. Unauthorised reproduction infringes Crown Copyright and may lead to prosecution or Civil Proceedings. Licence No. 100024277.

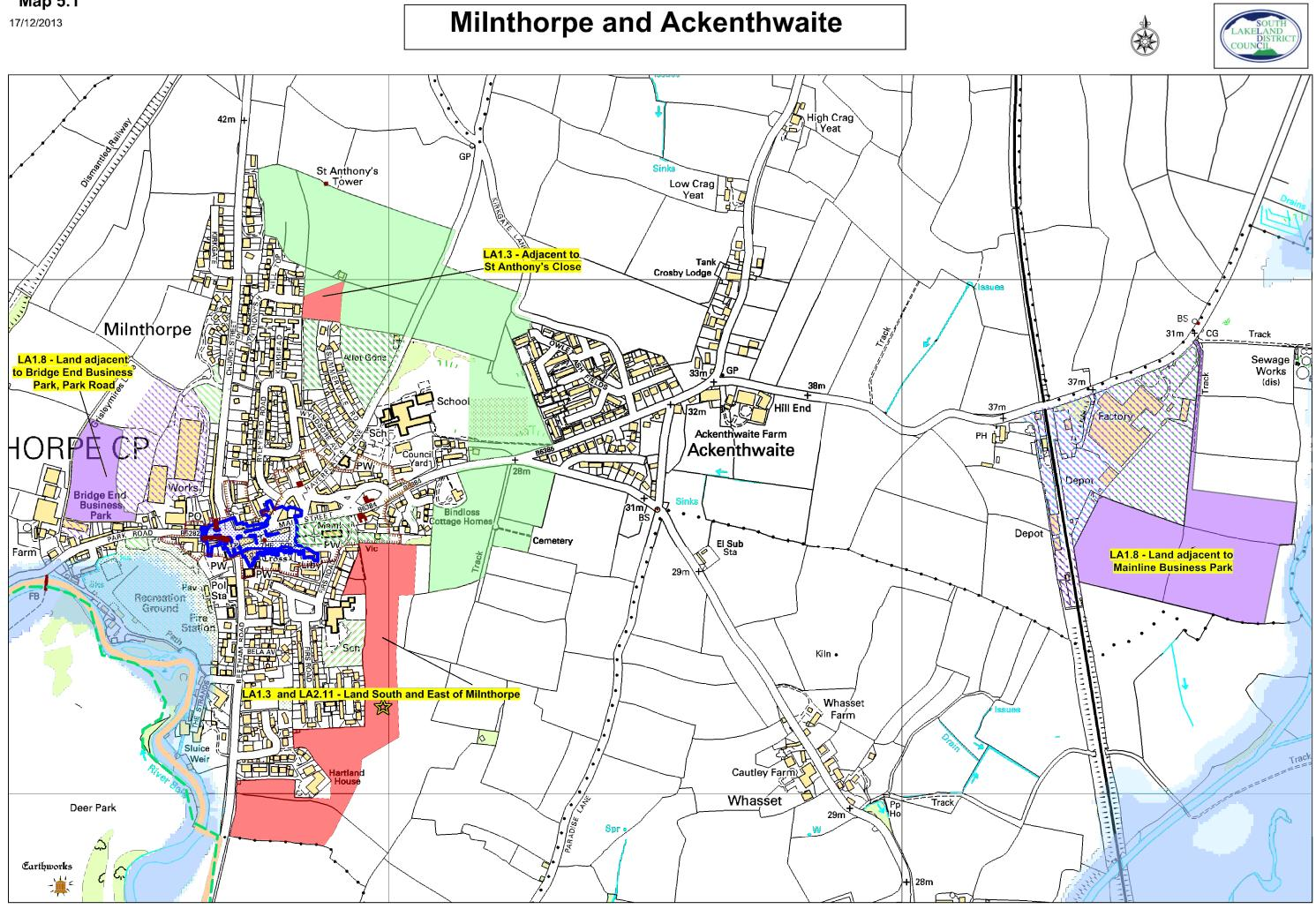
Map 4.2

### Kirkby Lonsdale Town Centre



17/12/2013



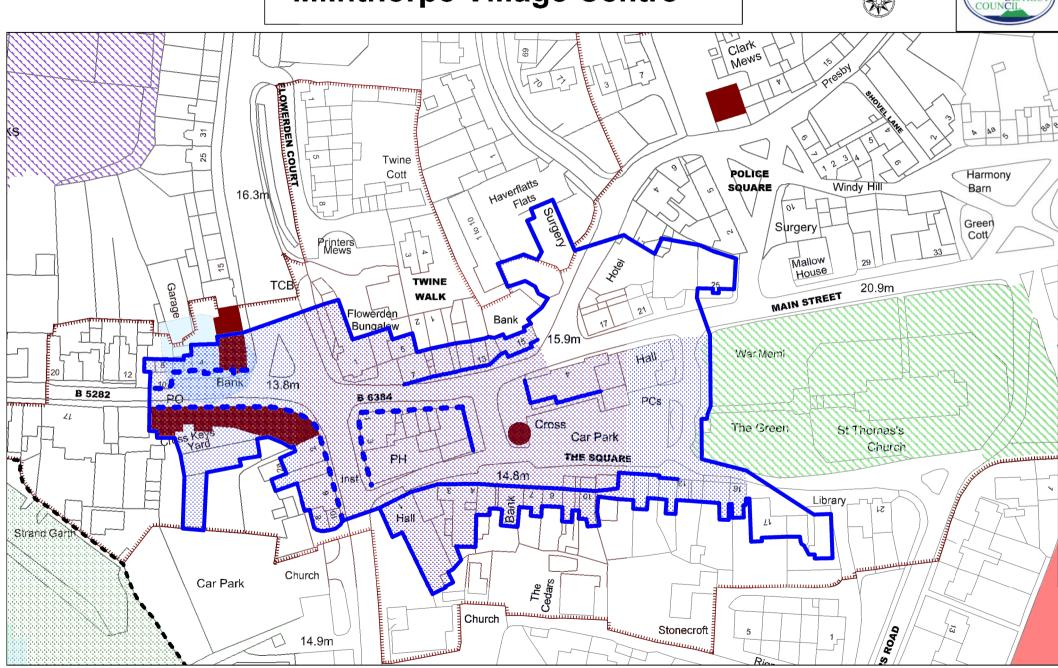


Reproduced from the Ordnance Survey mapping permission of the controller of Her Majesty's Stationary Office Crown Copyright. Unauthorised reproduction infringes Crown Copyright and may lead to prosecution or Civil Proceedings. Licence No. 100024277.



### **Milnthorpe Village Centre**

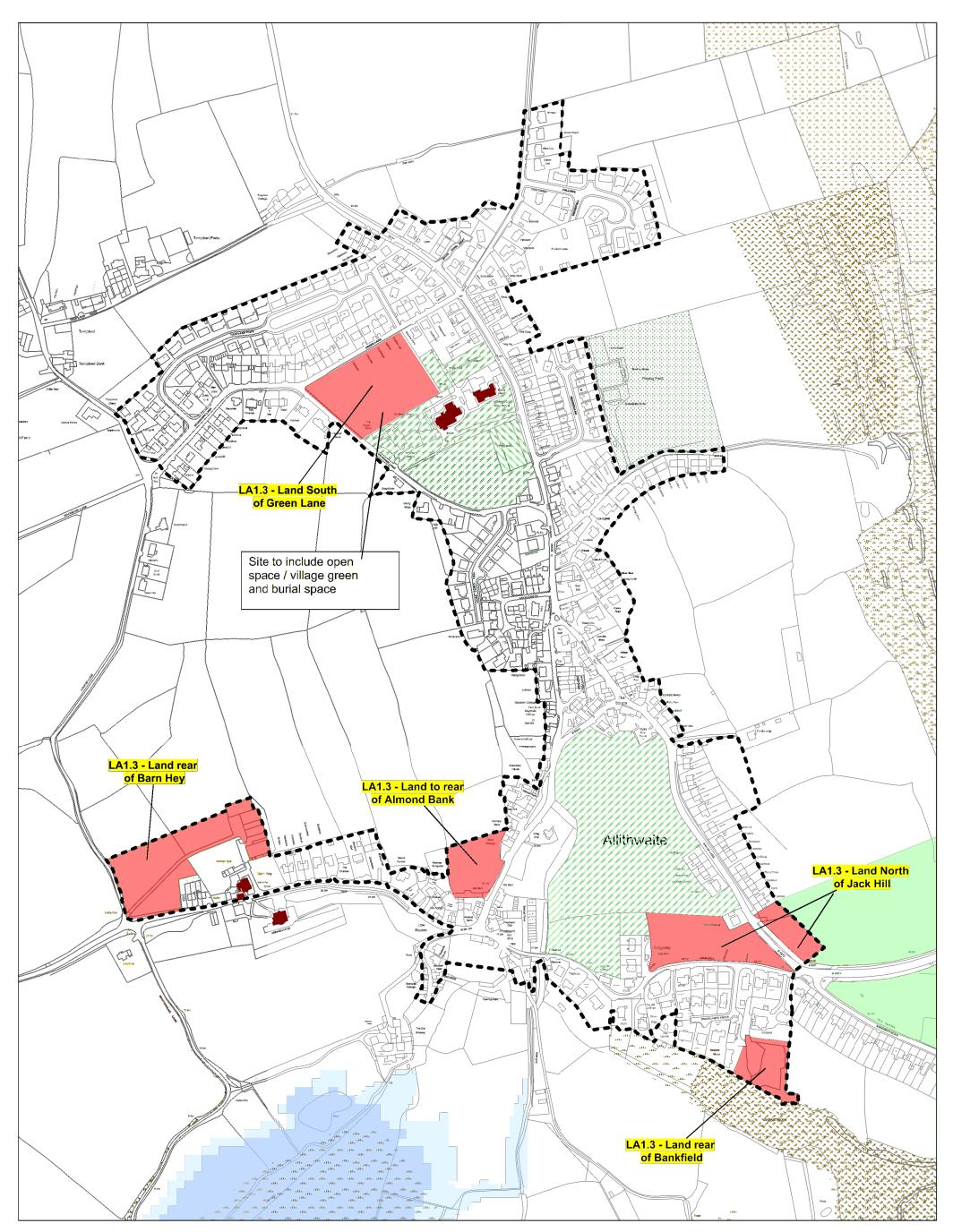
DISTRIC



Reproduced from the Ordnance Survey mapping permission of the controller of Her Majesty's Stationary Office Crown Copyright. Unauthorised reproduction infringes Crown Copyright and may lead to prosecution or Civil Proceedings. Licence No. 100024277.

17/12/2013

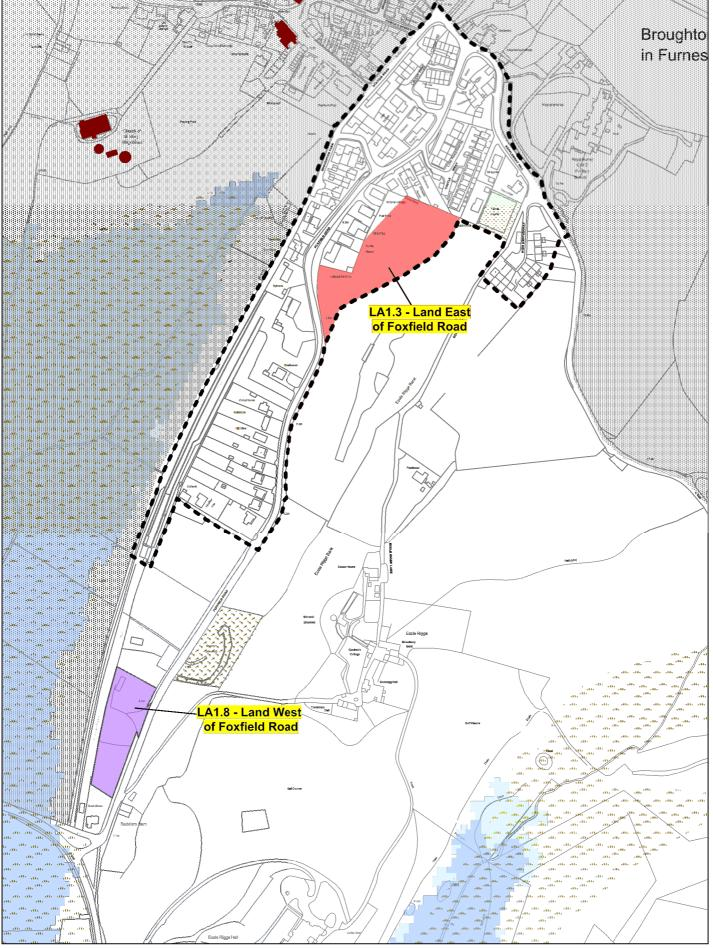




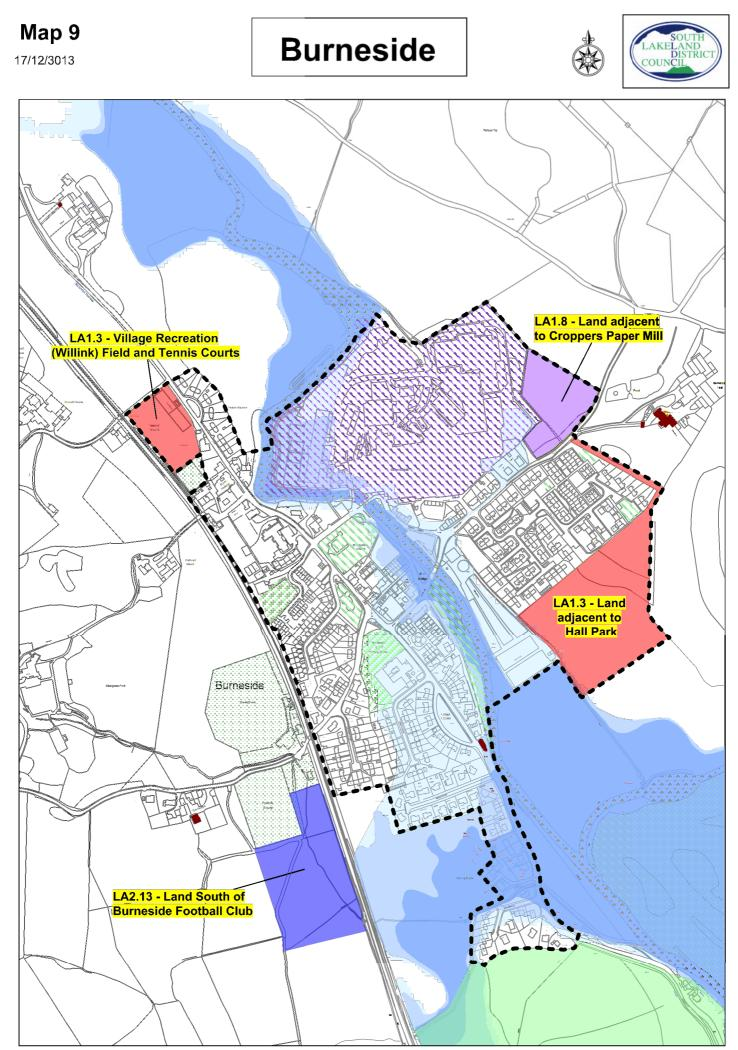
17/12/2013

### **Broughton in Furness**





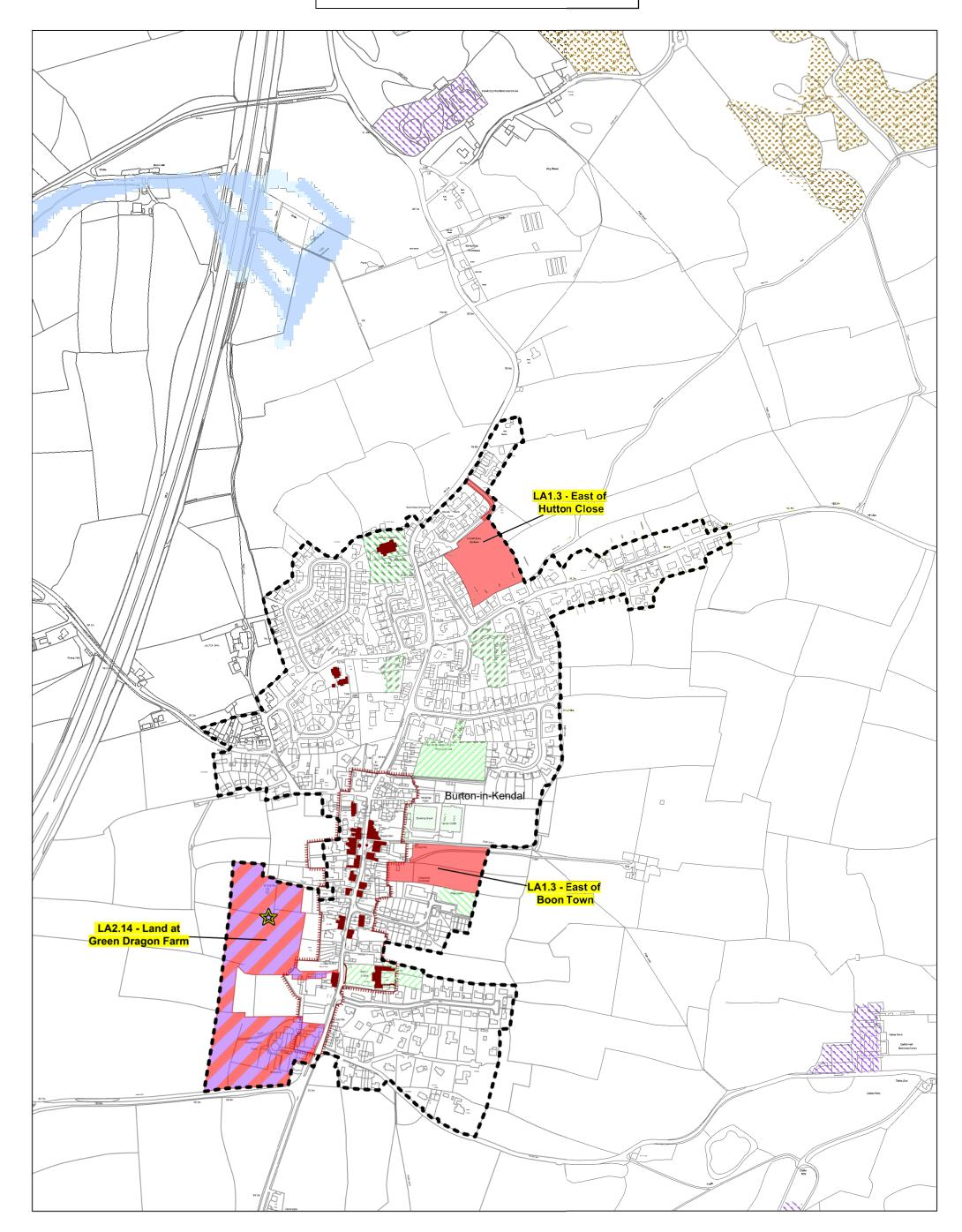
Reproduced from the Ordnance Survey mapping permission of the controller of Her Majesty's Stationary Office Crown Copyright. Unauthorised reproduction infringes Crown Copyright and may lead to prosecution or Civil Proceedings. Licence No. 100024277.



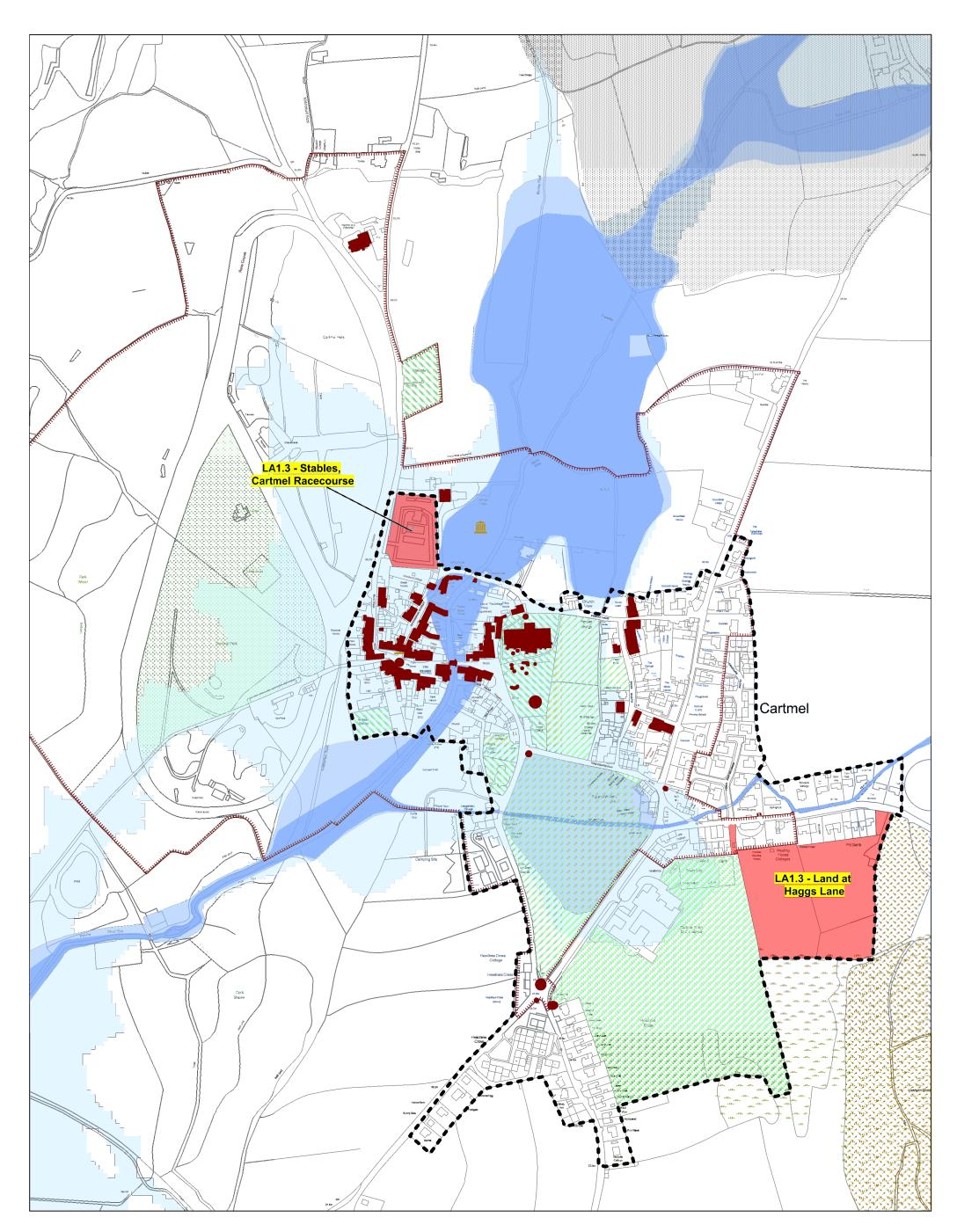
Reproduced from the Ordnance Survey mapping permission of the controller of Her Majesty's Stationary Office Crown Copyright. Unauthorised reproduction infringes Crown Copyright and may lead to prosecution or Civil Proceedings. Licence No. 100024277.

### **Burton in Kendal**







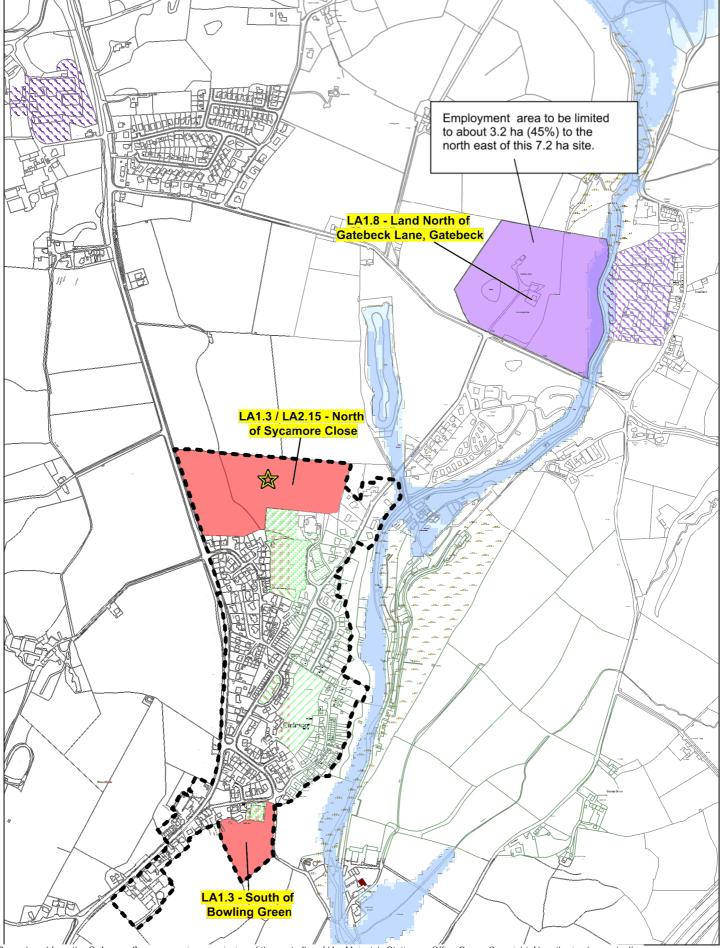




17/12/2013

### Endmoor with Gatebeck





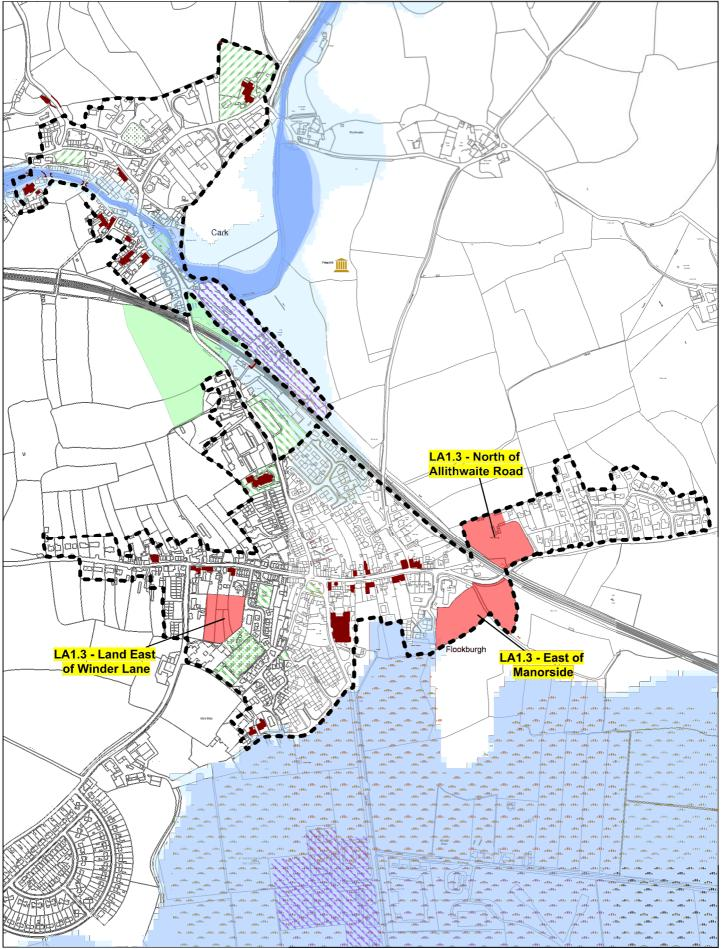
Reproduced from the Ordnance Survey mapping permission of the controller of Her Majesty's Stationary Office Crown Copyright. Unauthorised reproduction infringes Crown Copyright and may lead to prosecution or Civil Proceedings. Licence No. 100024277.



17/12/2013

### Flookburgh and Cark

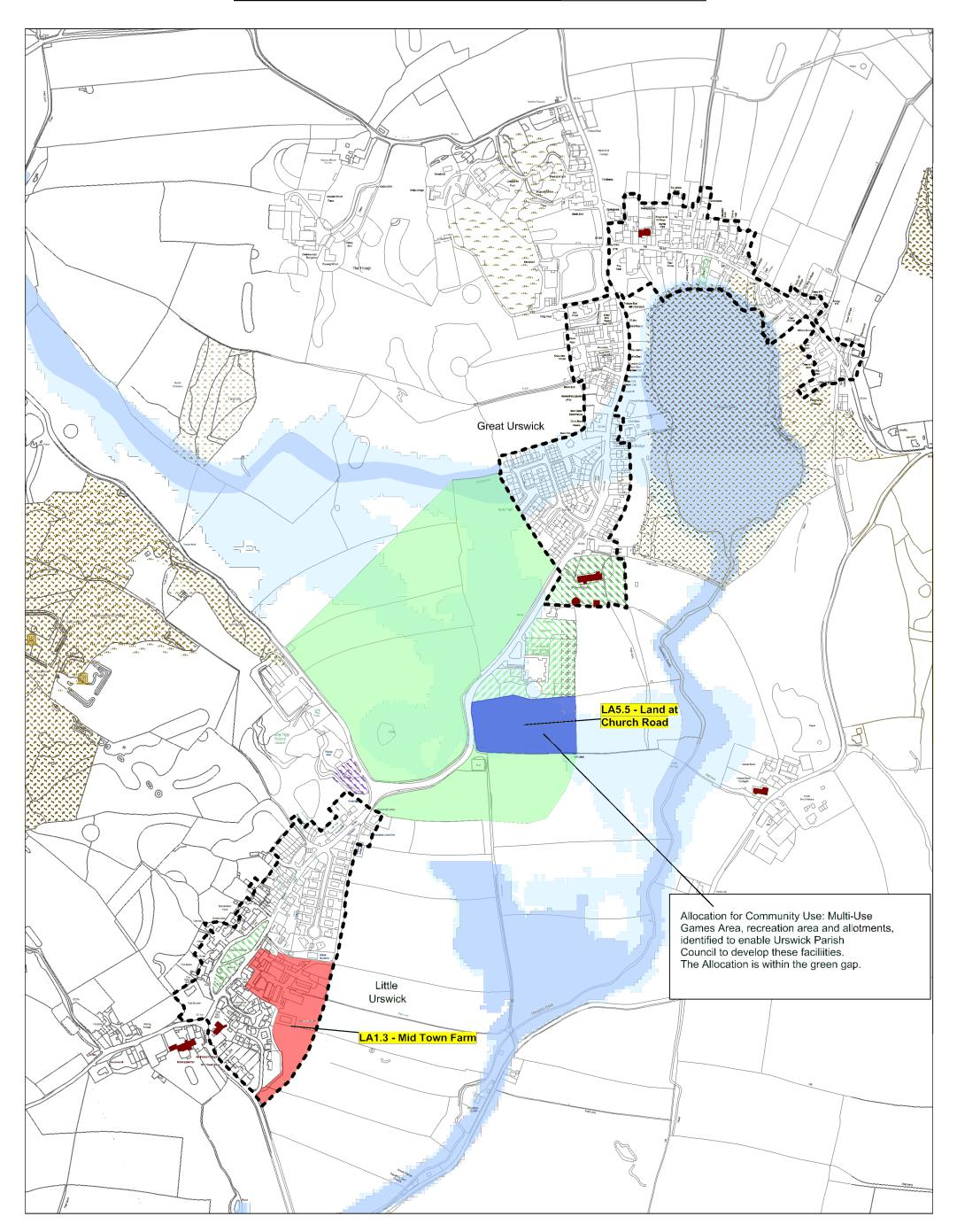




17/12/2013

### Great Urswick & Little Urswick

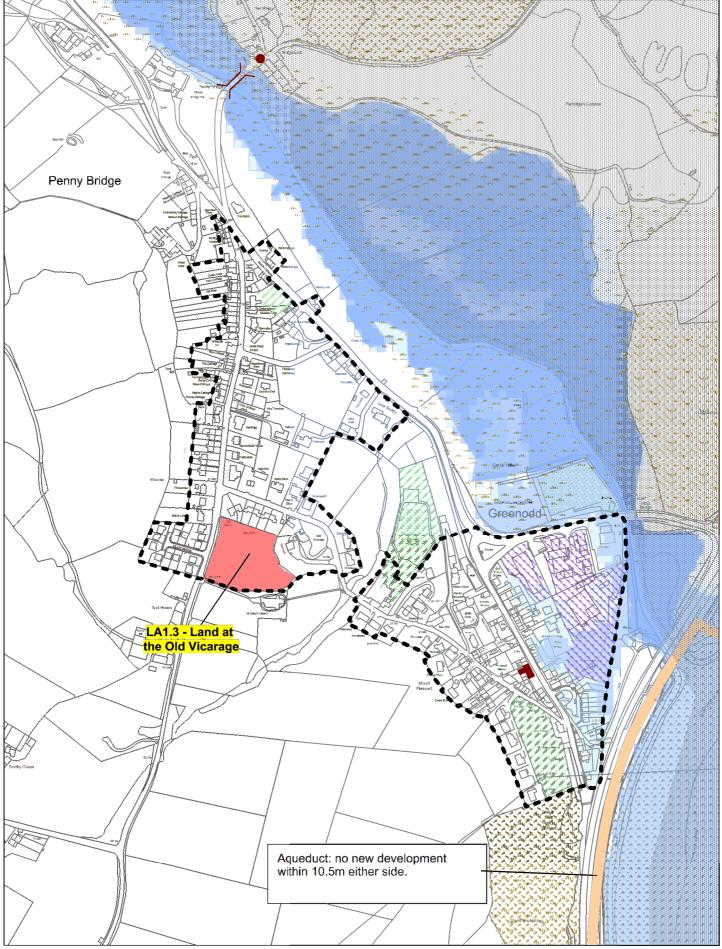


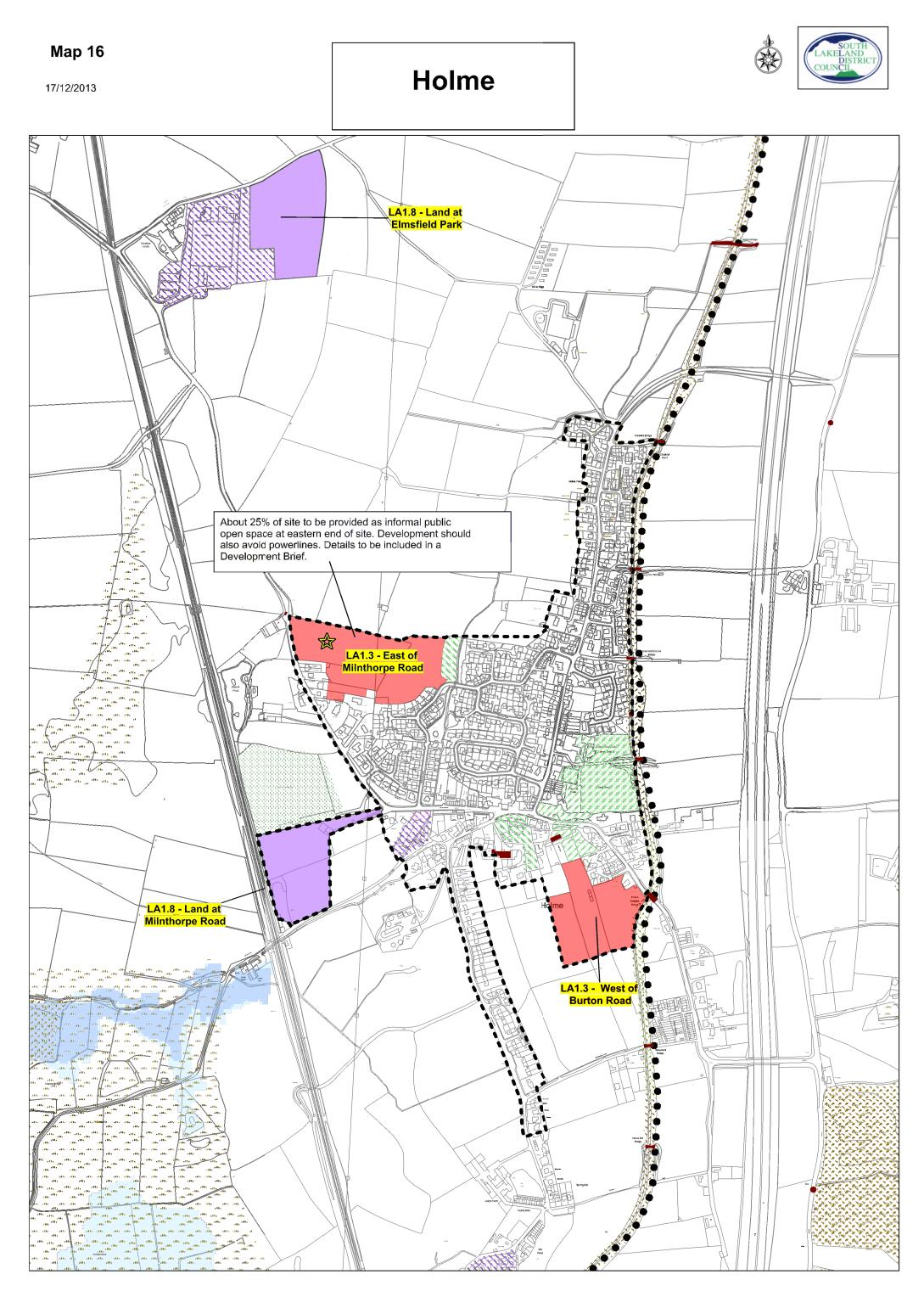


17/12/2013

# Greenodd & Penny Bridge

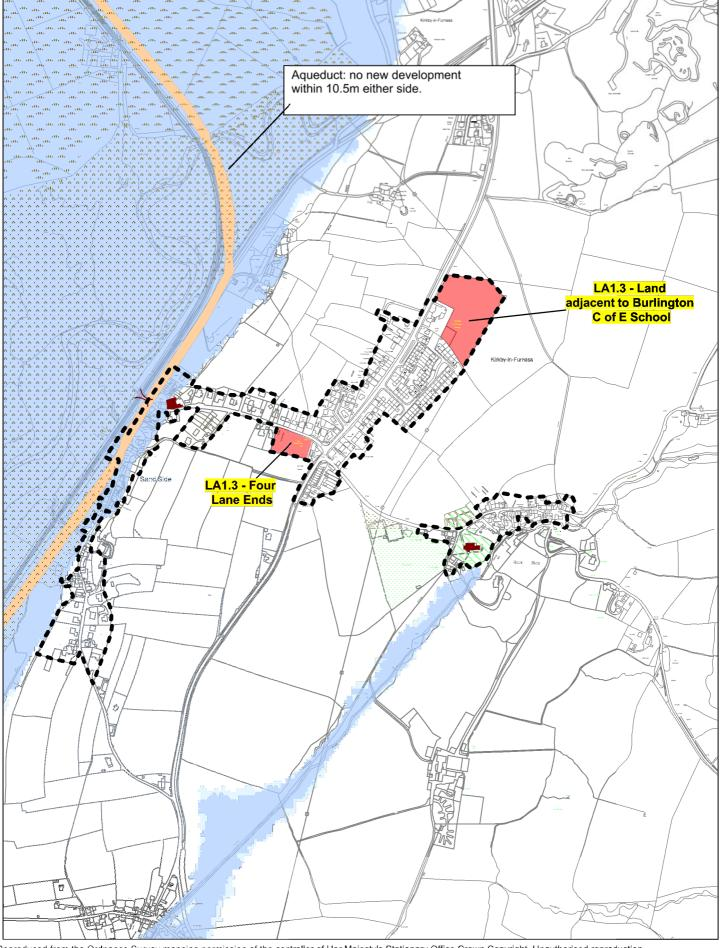


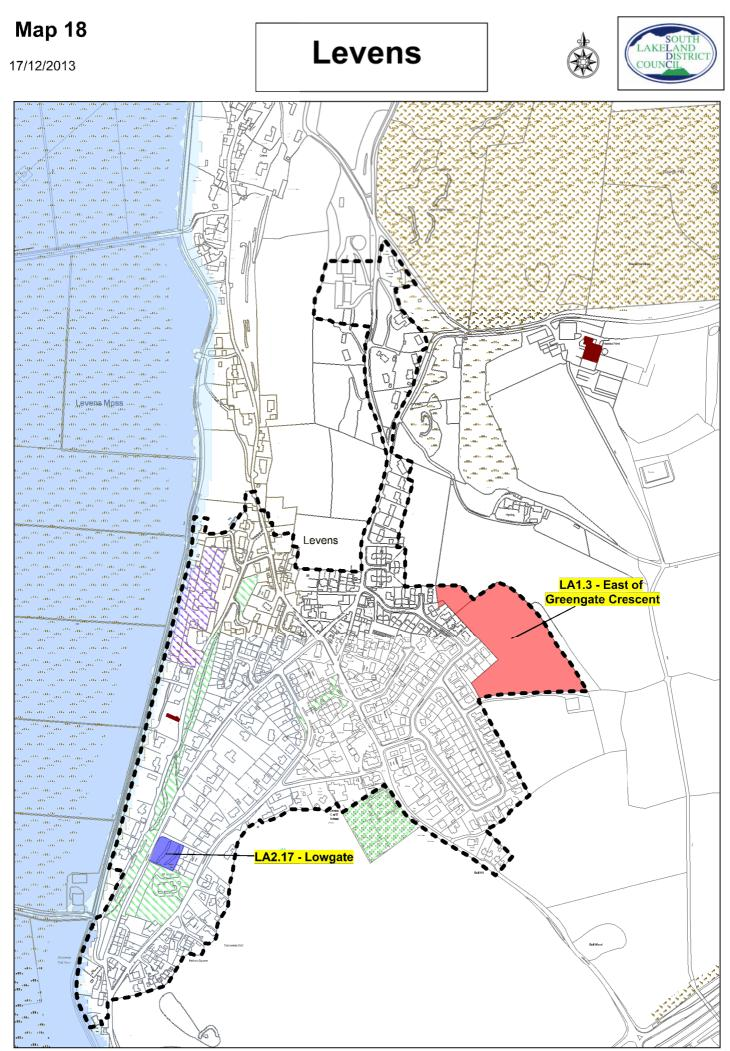


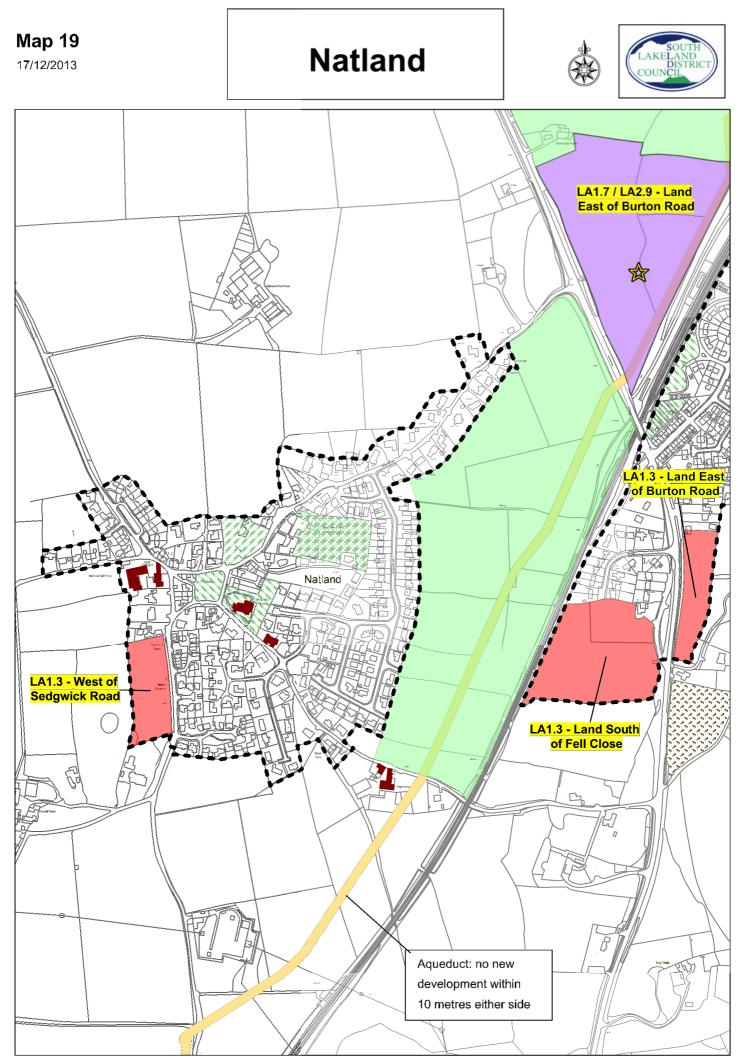


### **Kirkby in Furness**

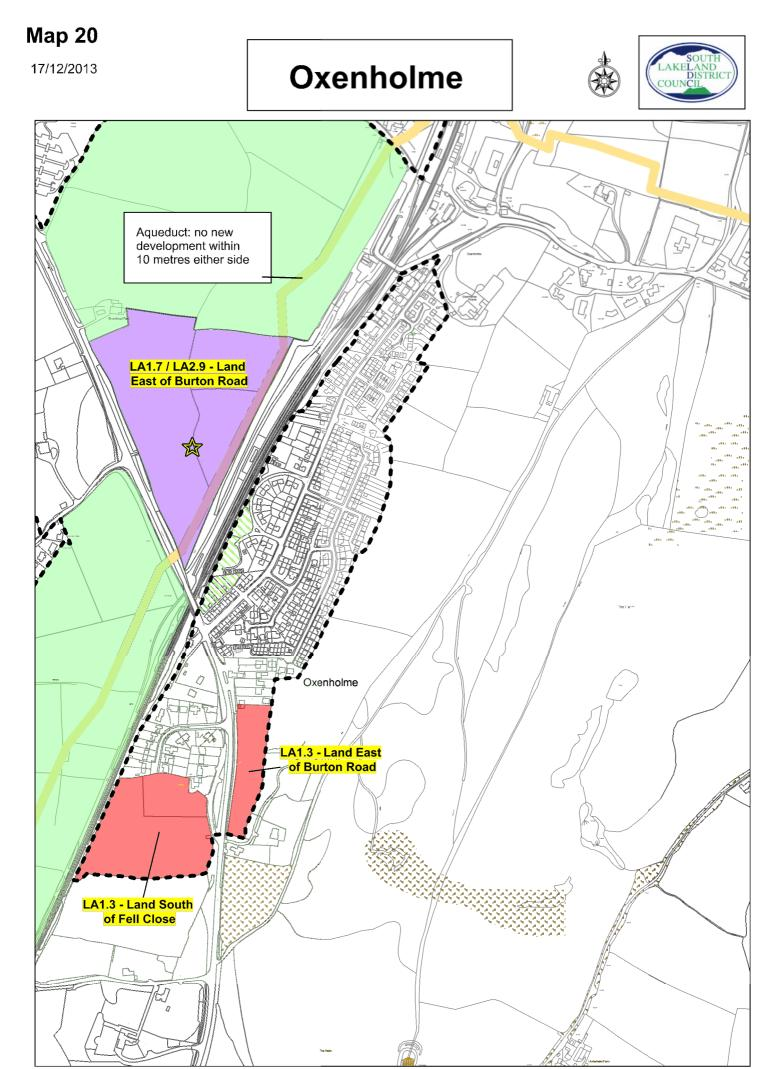








Reproduced from the Ordnance Survey mapping permission of the controller of Her Majesty's Stationary Office Crown Copyright. Unauthorised reproduction infringes Crown Copyright and may lead to prosecution or Civil Proceedings. Licence No. 100024277.

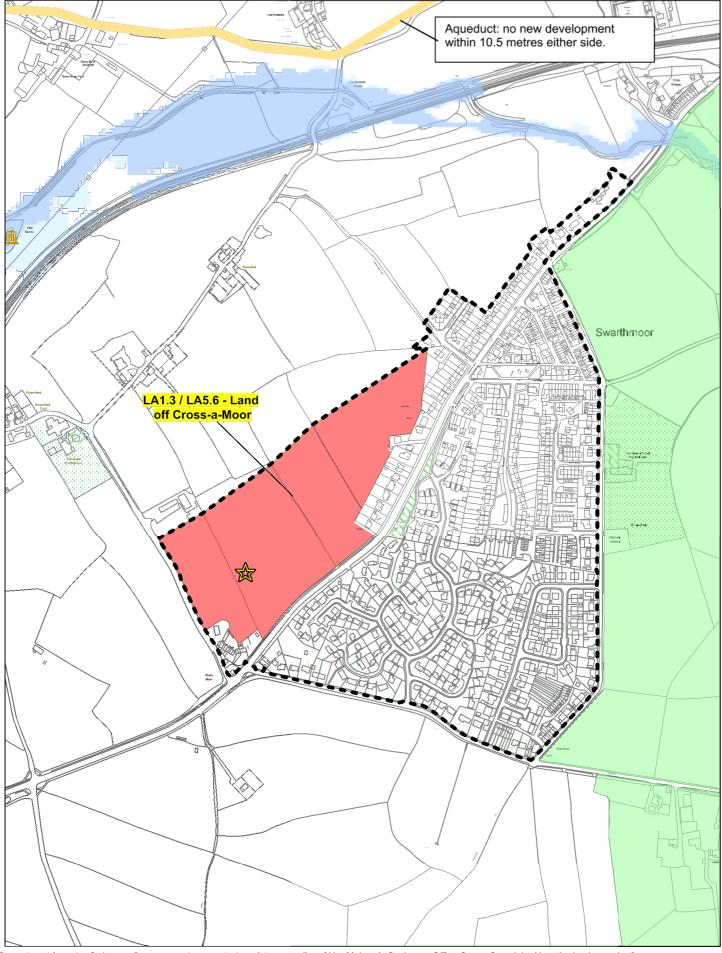


Reproduced from the Ordnance Survey mapping permission of the controller of Her Majesty's Stationary Office Crown Copyright. Unauthorised reproduction infringes Crown Copyright and may lead to prosecution or Civil Proceedings. Licence No. 100024277.

17/12/2013

### **Swarthmoor**





Reproduced from the Ordnance Survey mapping permission of the controller of Her Majesty's Stationary Office Crown Copyright. Unauthorised reproduction infringes Crown Copyright and may lead to prosecution or Civil Proceedings. Licence No. 100024277.

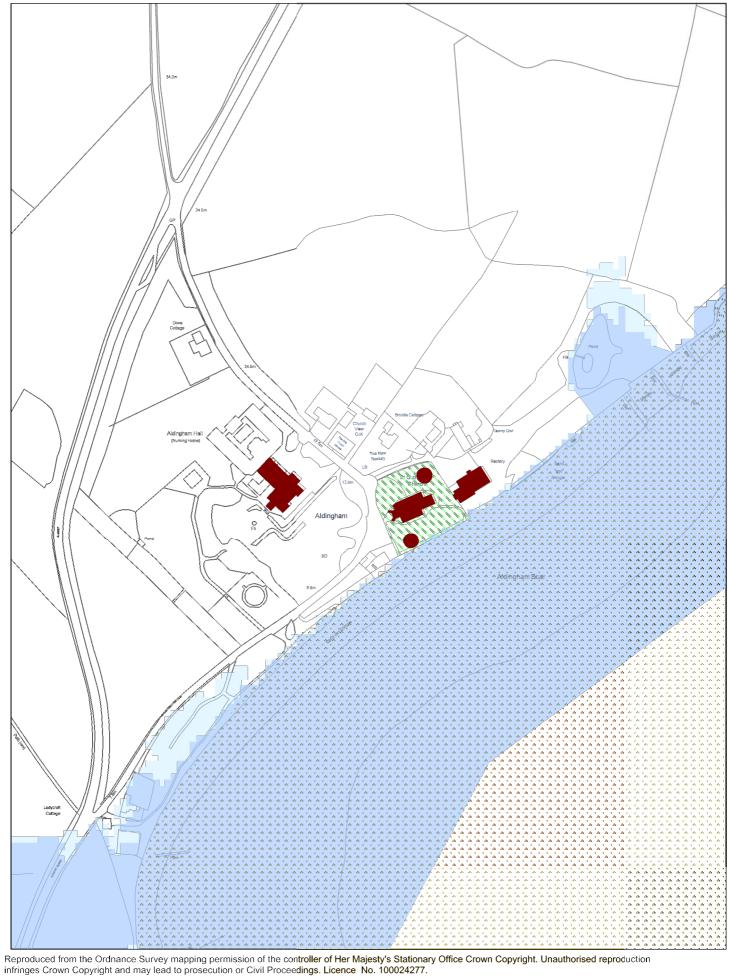


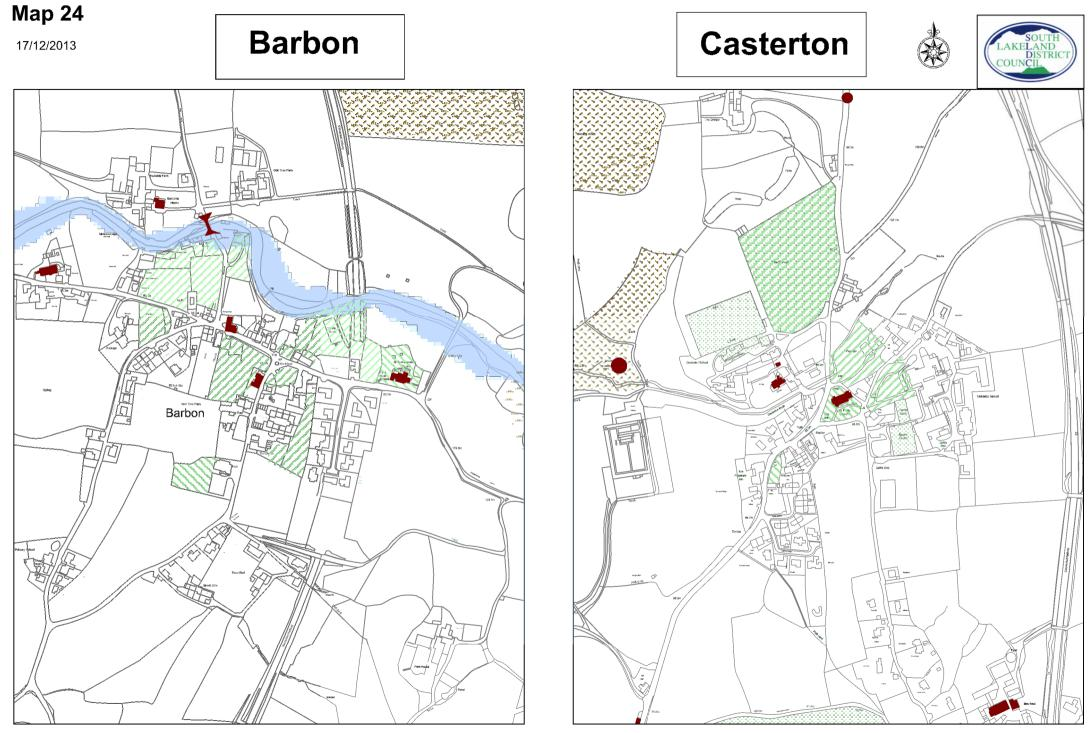
17/12/2013

## Aldingham

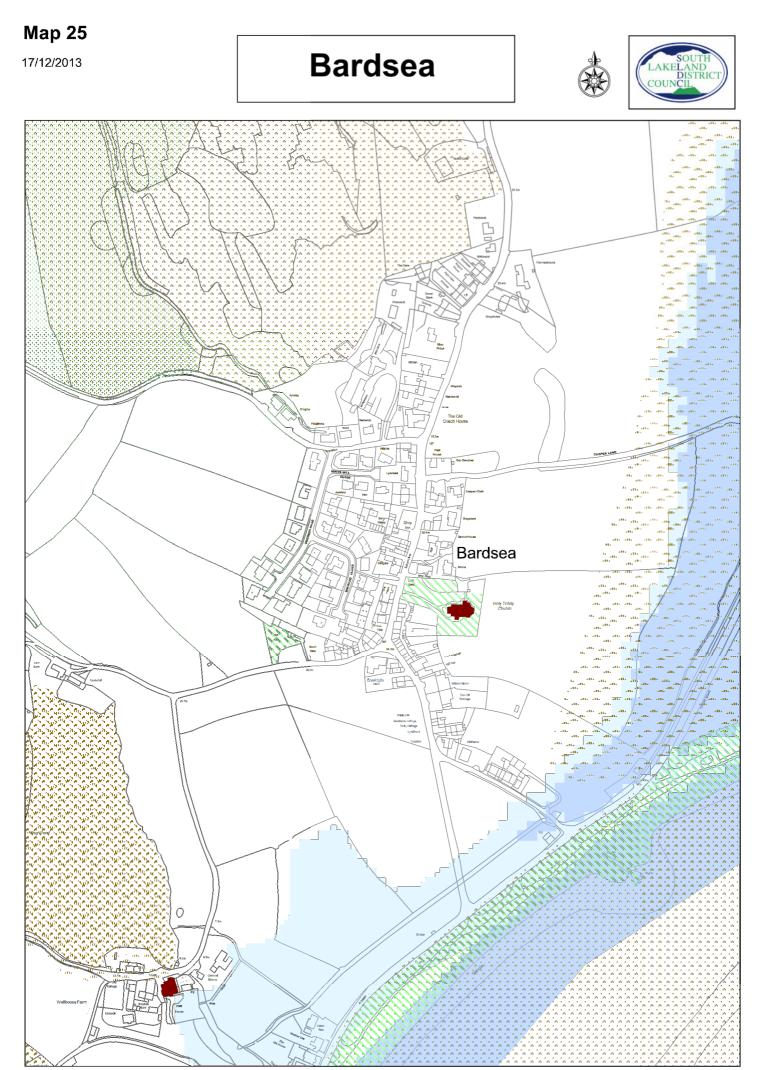








Reproduced from the Ordnance Survey mapping permission of the controller of Her Majesty's Stationary Office Crown Copyright. Unauthorised reproduction infringes Crown Copyright and may lead to prosecution or Civil Proceedings. Licence No. 100024277.



Reproduced from the Ordnance Survey mapping permission of the controller of Her Majesty's Stationary Office Crown Copyright. Unauthorised reproduction infringes Crown Copyright and may lead to prosecution or Civil Proceedings. Licence No. 100024277.

17/12/2013

## Baycliff





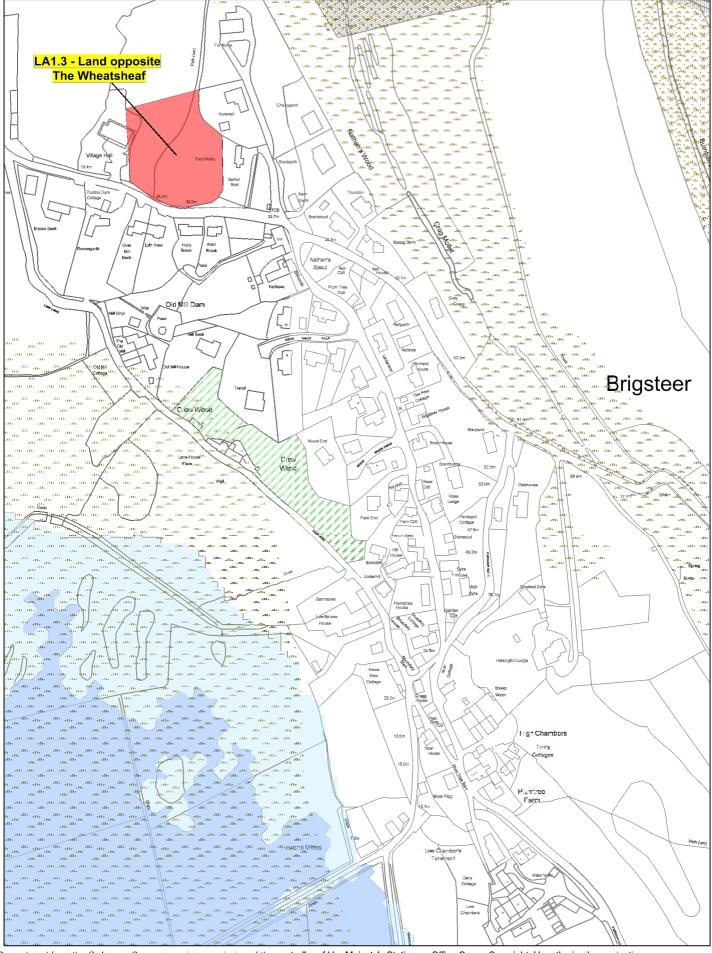
Reproduced from the Ordnance Survey mapping permission of the controller of Her Majesty's Stationary Office Crown Copyright. Unauthorised reproduction infringes Crown Copyright and may lead to prosecution or Civil Proceedings. Licence No. 100024277.

17/12/2013

## Brigsteer







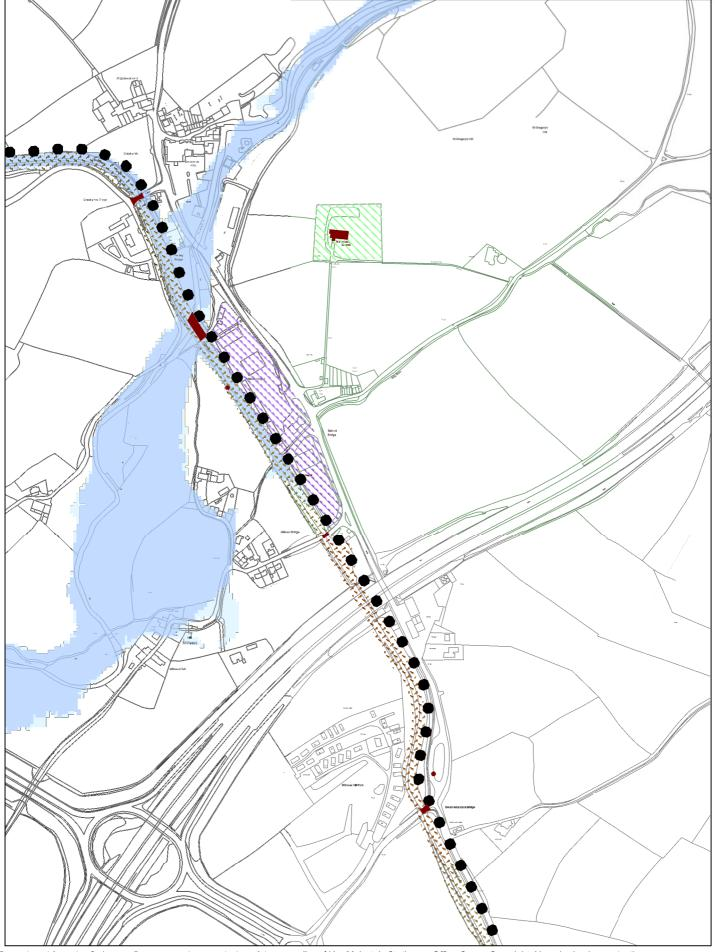
Reproduced from the Ordnance Survey mapping permission of the controller of Her Majesty's Stationary Office Crown Copyright. Unauthorised reproduction infringes Crown Copyright and may lead to prosecution or Civil Proceedings. Licence No. 100024277.



17/12/2013

## Crooklands



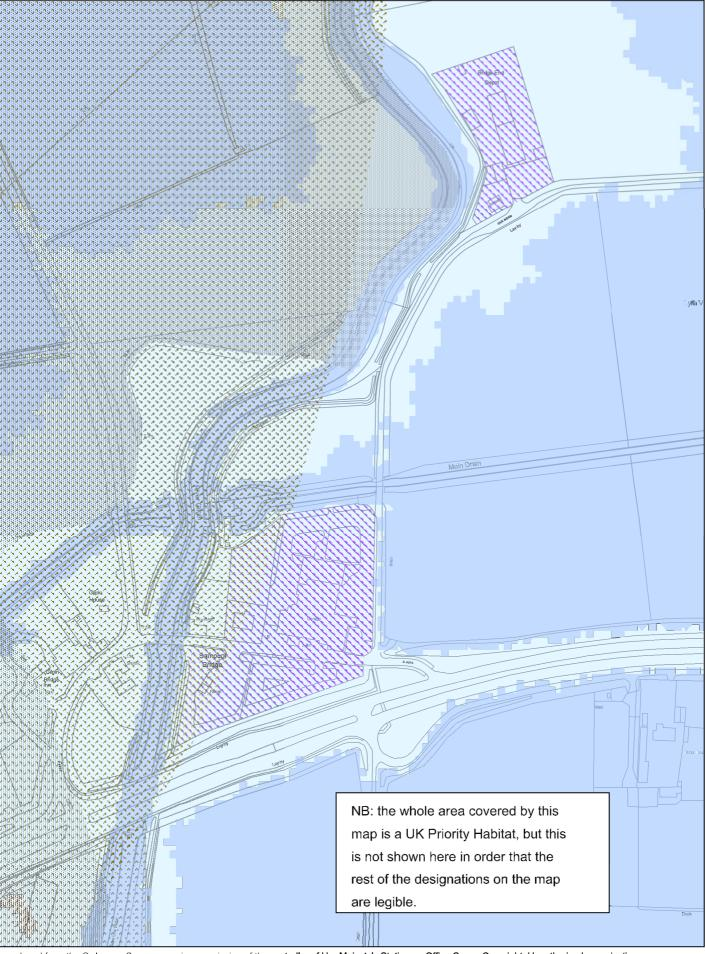


Reproduced from the Ordnance Survey mapping permission of the controller of Her Majesty's Stationary Office Crown Copyright. Unauthorised reproduction infringes Crown Copyright and may lead to prosecution or Civil Proceedings. Licence No. 100024277.

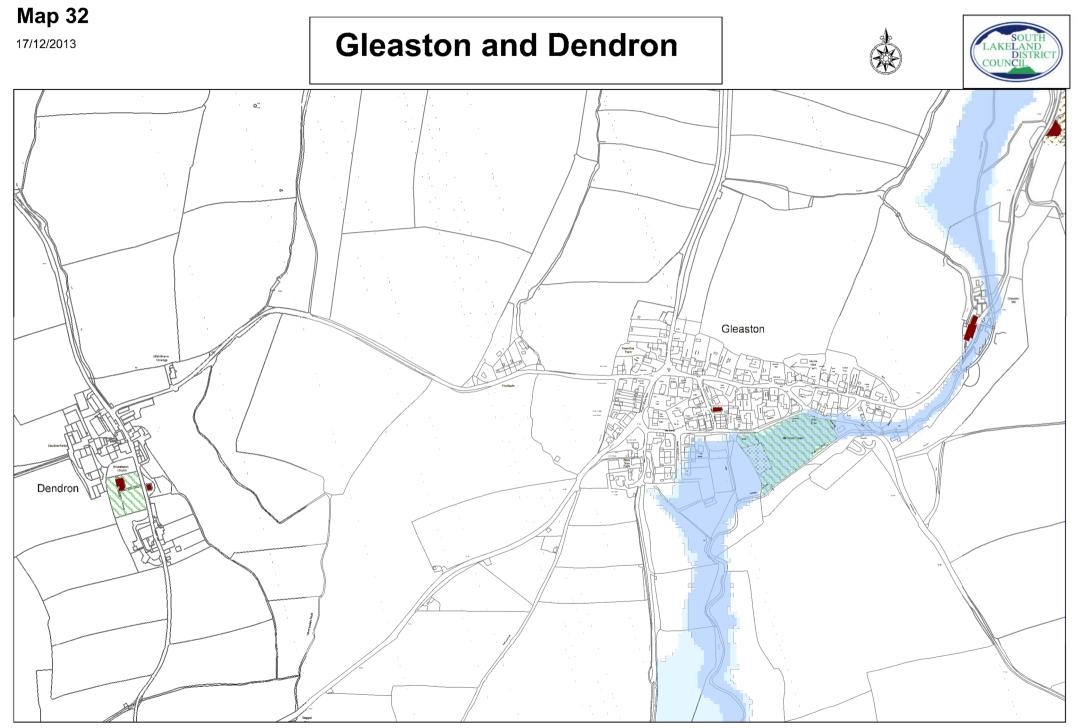
17/12/2013

# Gilpin Bridge, near Levens

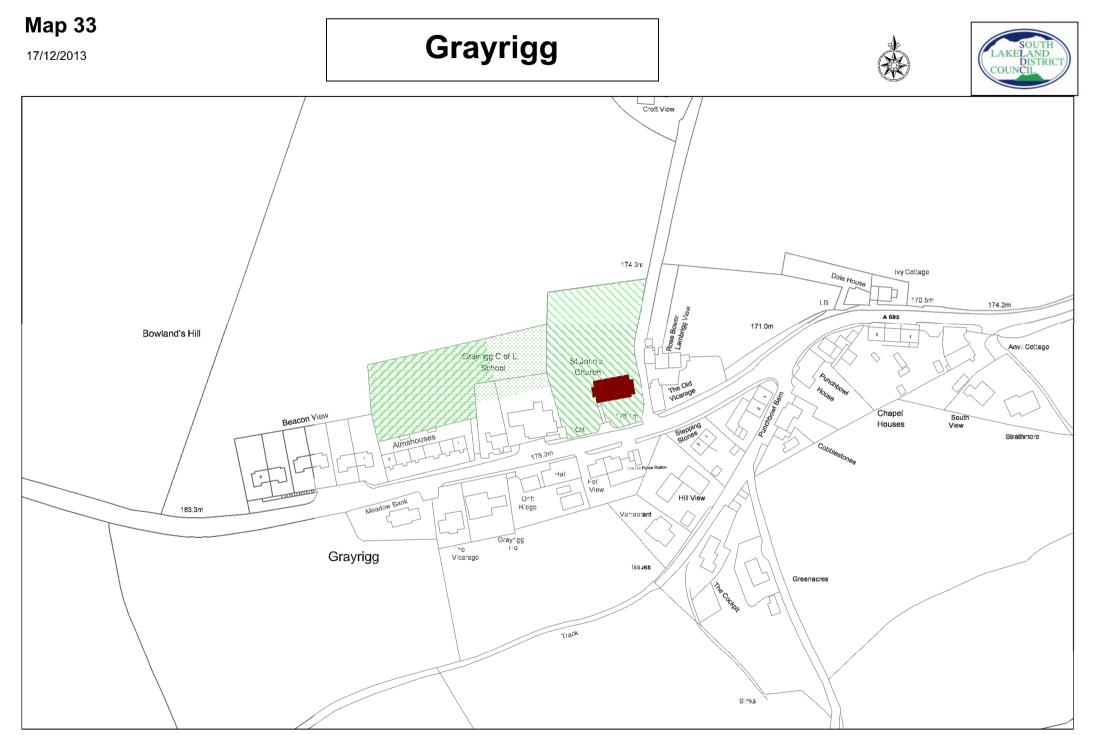




Reproduced from the Ordnance Survey mapping permission of the controller of Her Majesty's Stationary Office Crown Copyright. Unauthorised reproduction infringes Crown Copyright and may lead to prosecution or Civil Proceedings. Licence No. 100024277.



Reproduced from the Ordnance Survey mapping permission of the controller of Her Majesty's Stationary Office Crown Copyright. Unauthorised reproduction infringes Crown Copyright and may lead to prosecution or Civil Proceedings. Licence No. 100024277.



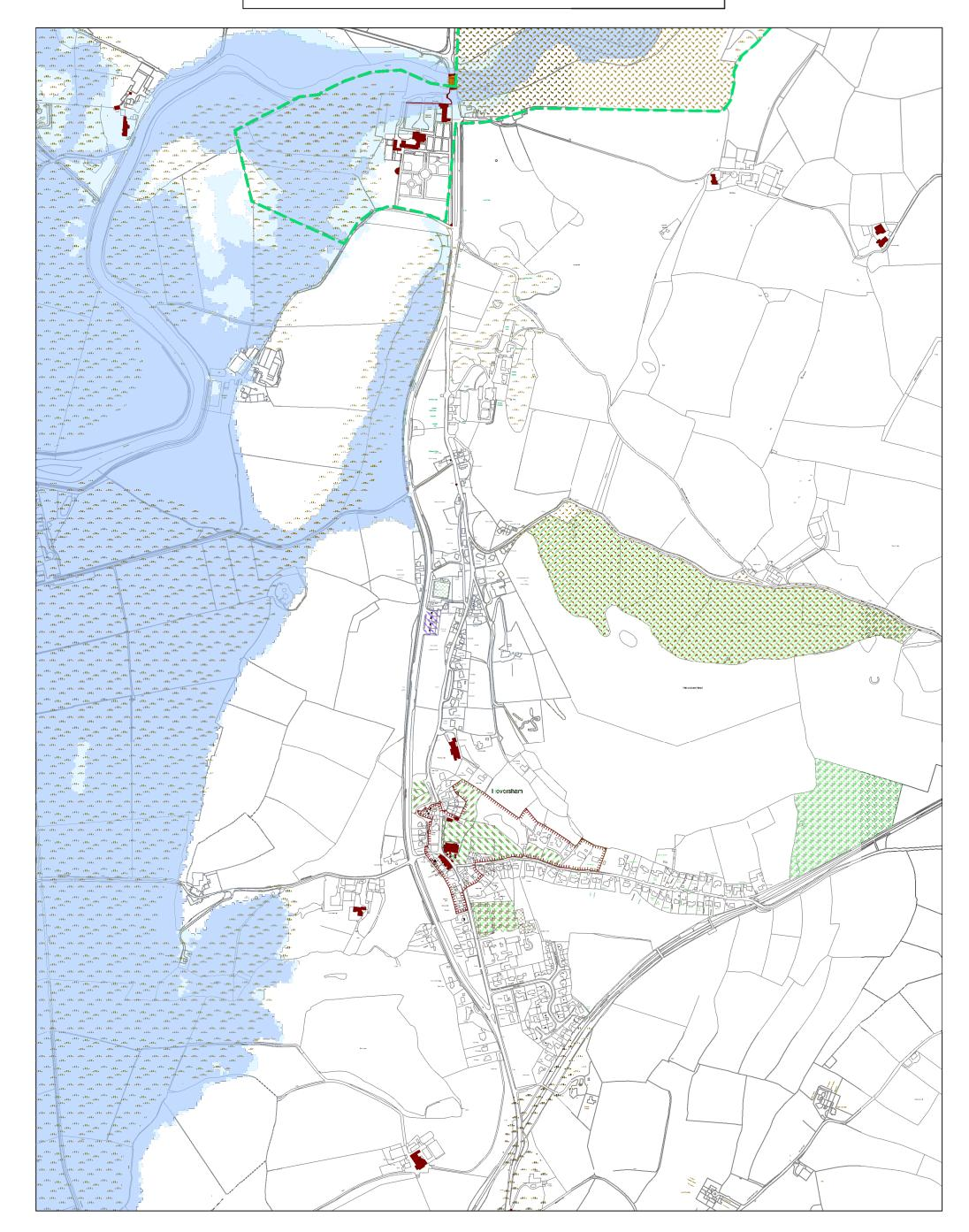
Reproduced from the Ordnance Survey mapping permission of the controller of Her Majesty's Stationary Office Crown Copyright. Unauthorised reproduction infringes Crown Copyright and may lead to prosecution or Civil Proceedings. Licence No. 100024277.

Map 34

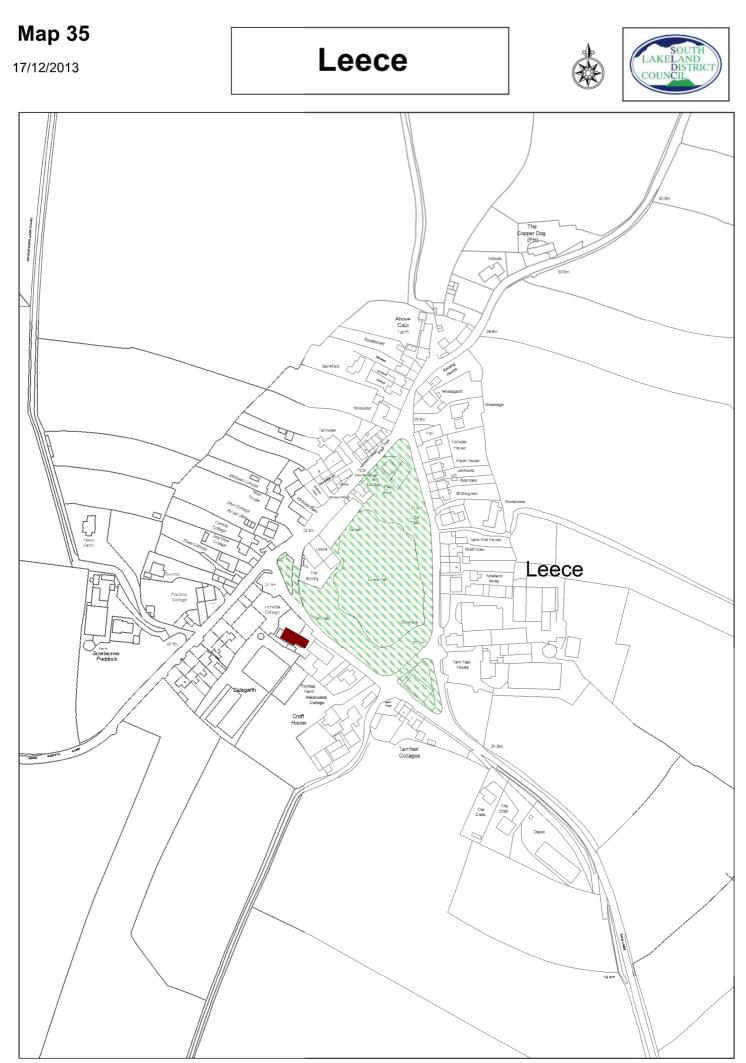
17/12/2013

# Heversham and Leasgill





Reproduced from the Ordnance Survey mapping permission of the controller of Her Majesty's Stationary Office Crown Copyright. Unauthorised reproduction infringes Crown Copyright and may lead to prosecution or Civil Proceedings. Licence No. 100024277.



Reproduced from the Ordnance Survey mapping permission of the controller of Her Majesty's Stationary Office Crown Copyright. Unauthorised reproduction infringes Crown Copyright and may lead to prosecution or Civil Proceedings. Licence No. 100024277.

17/12/2013

### Lindal in Furness



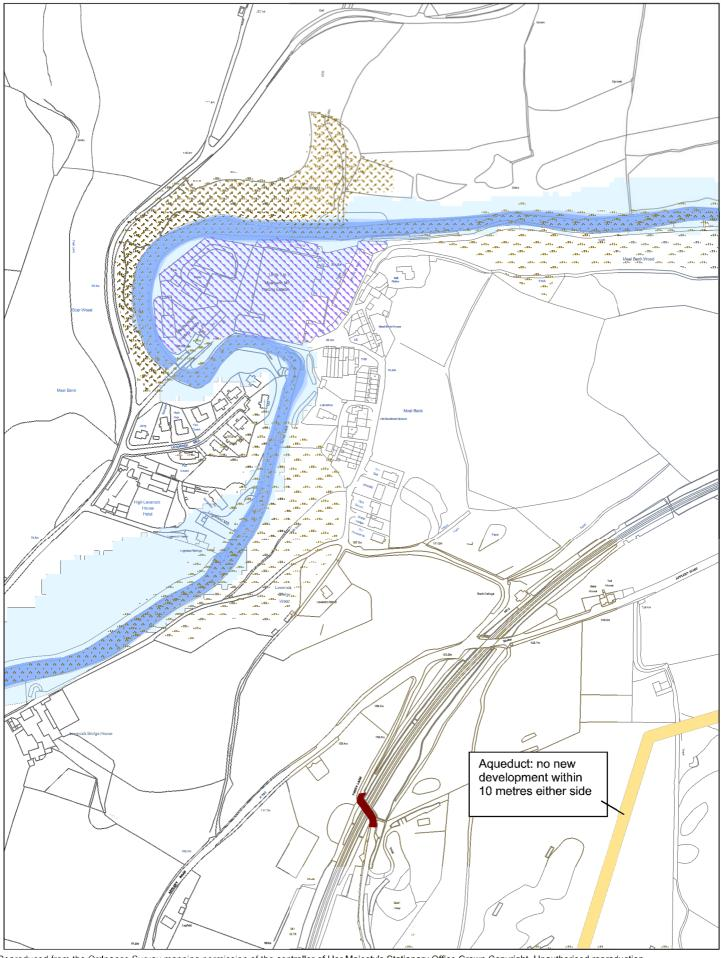


Reproduced from the Ordnance Survey mapping permission of the controller of Her Majesty's Stationary Office Crown Copyright. Unauthorised reproduction infringes Crown Copyright and may lead to prosecution or Civil Proceedings. Licence No. 100024277.

17/12/2013

### **Meal Bank**





Reproduced from the Ordnance Survey mapping permission of the controller of Her Majesty's Stationary Office Crown Copyright. Unauthorised reproduction infringes Crown Copyright and may lead to prosecution or Civil Proceedings. Licence No. 100024277.

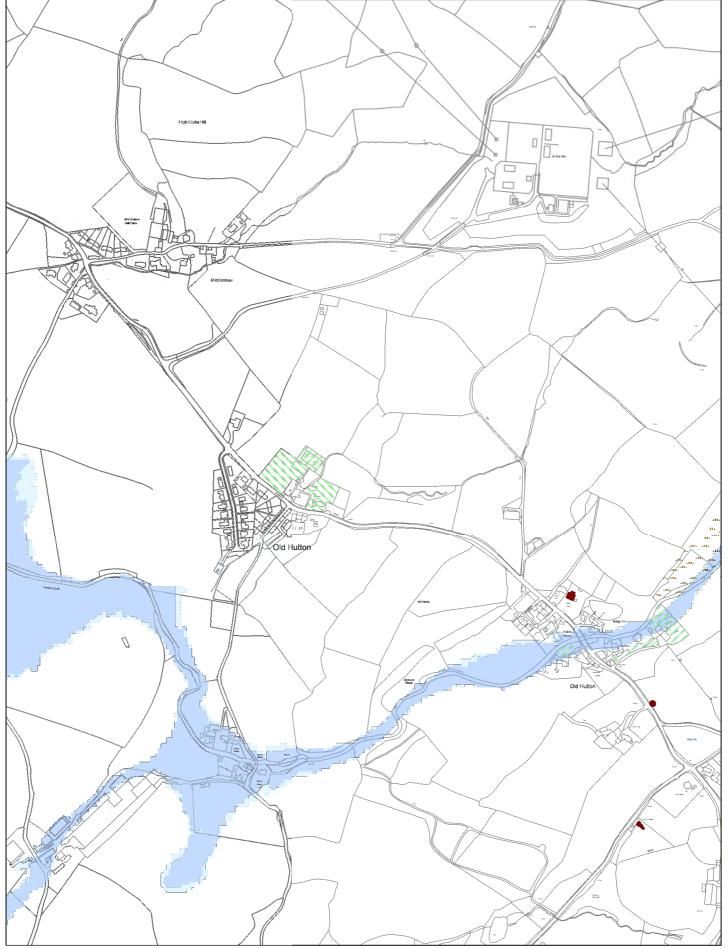


17/12/2013

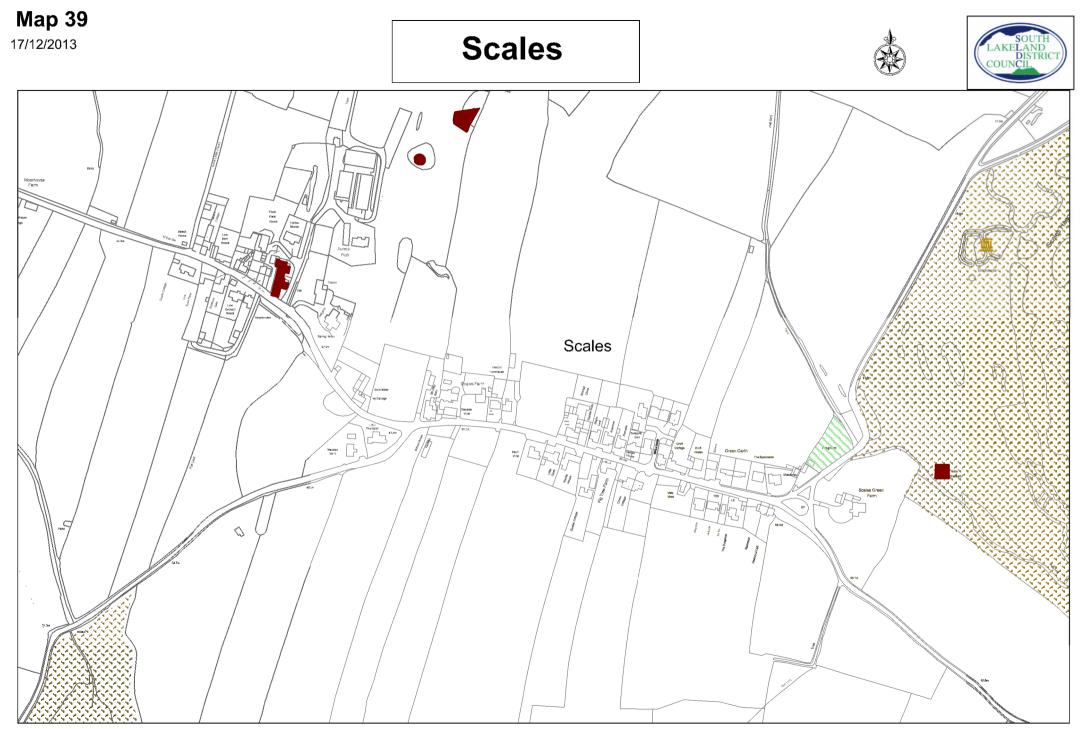
# **Old Hutton**

including Middleshaw and Bridgend





Reproduced from the Ordnance Survey mapping permission of the controller of Her Majesty's Stationary Office Crown Copyright. Unauthorised reproduction infringes Crown Copyright and may lead to prosecution or Civil Proceedings. Licence No. 100024277.



Reproduced from the Ordnance Survey mapping permission of the controller of Her Majesty's Stationary Office Crown Copyright. Unauthorised reproduction infringes Crown Copyright and may lead to prosecution or Civil Proceedings. Licence No. 100024277.



Reproduced from the Ordnance Survey mapping permission of the controller of Her Majesty's Stationary Office Crown Copyright. Unauthorised reproduction infringes Crown Copyright and may lead to prosecution or Civil Proceedings. Licence No. 100024277.



### **Stainton with Adgarley**





Reproduced from the Ordnance Survey mapping permission of the controller of Her Majesty's Stationary Office Crown Copyright. Unauthorised reproduction infringes Crown Copyright and may lead to prosecution or Civil Proceedings. Licence No. 100024277.